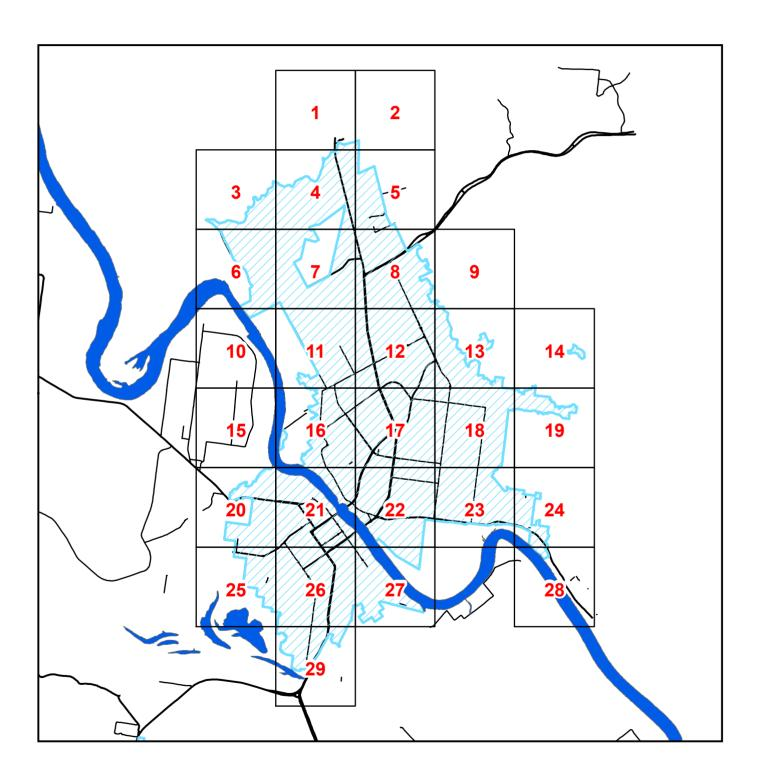
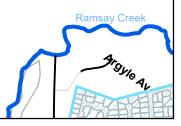
## Rockhampton Reticulated Water Service Area

## Map Series

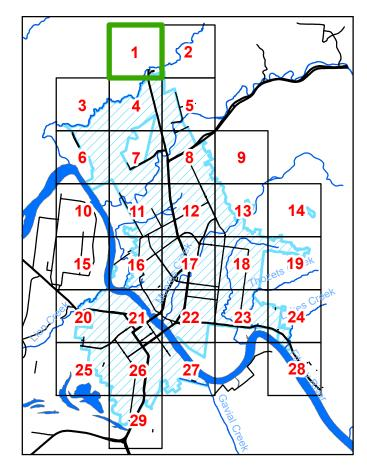








Joins Map 4



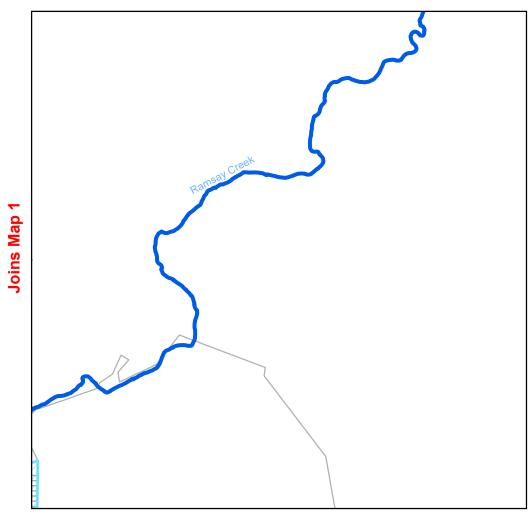
## Legend

Reticulated Water Service Area

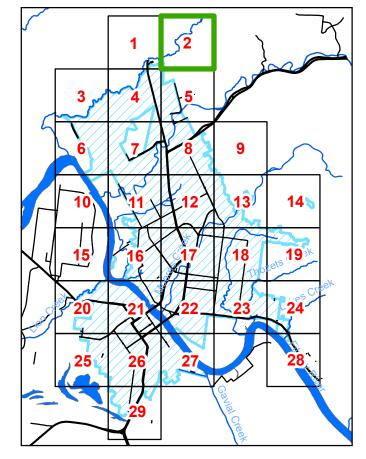
1:15,000







Joins Map 5



## Legend

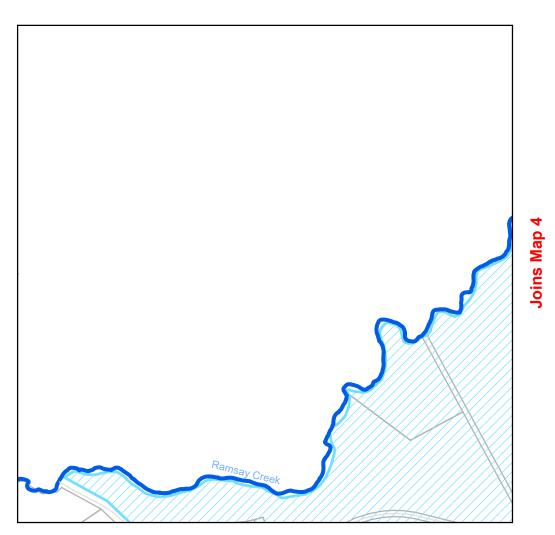


Reticulated Water Service Area

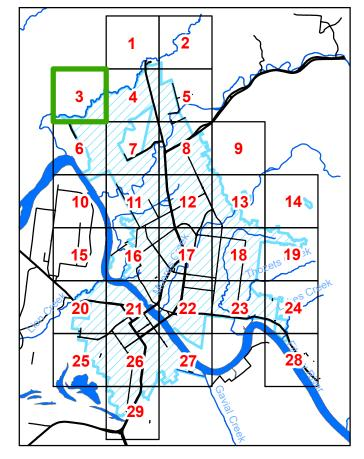
1:15,000







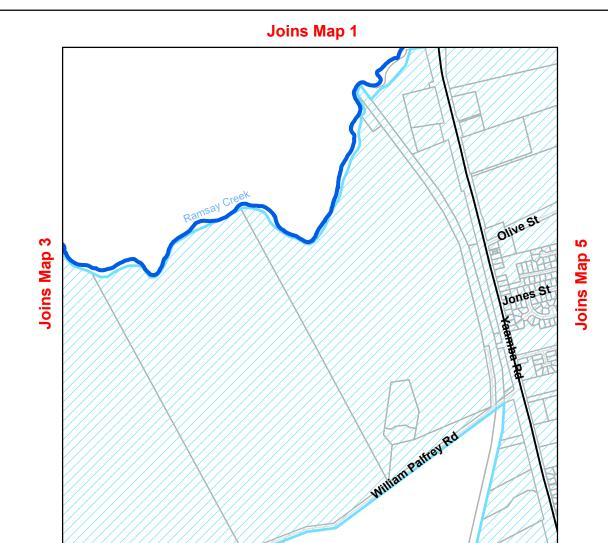
Joins Map 6

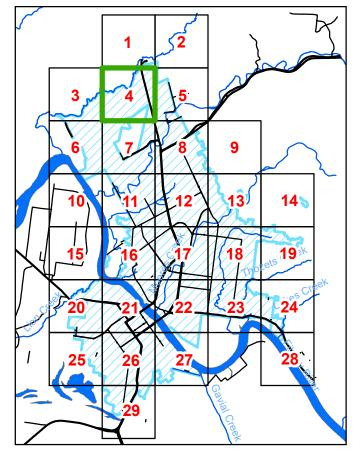


## Legend

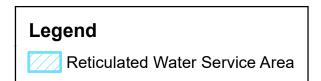
Reticulated Water Service Area






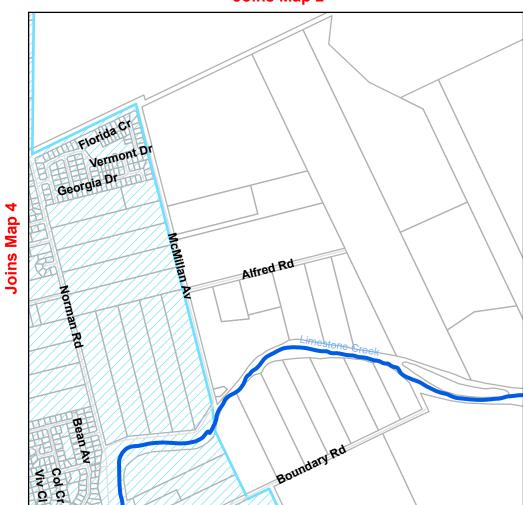


# Map

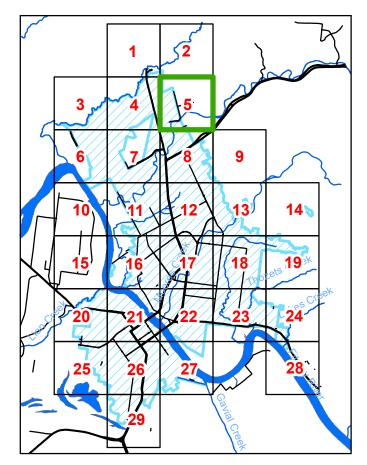








Joins Map 8



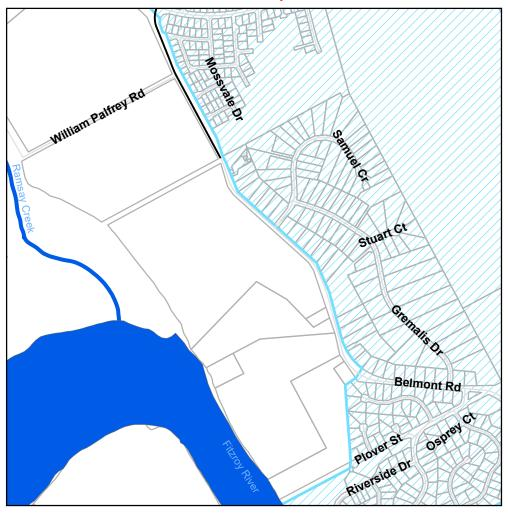
## Legend

Reticulated Water Service Area

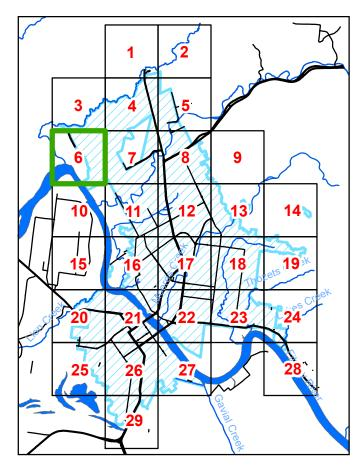
1:15,000







Joins Map 10



# Map 6

Joins Map 7

## Legend



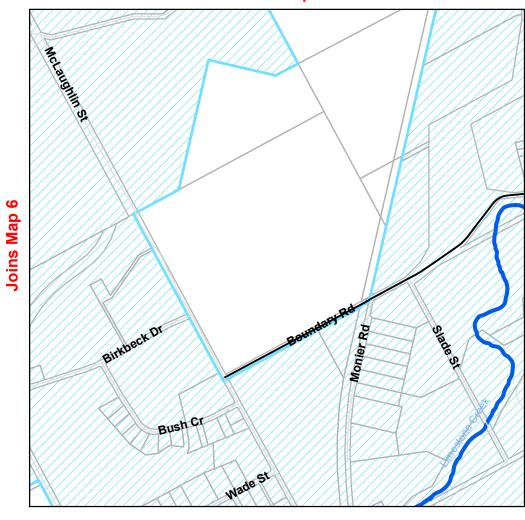
Reticulated Water Service Area

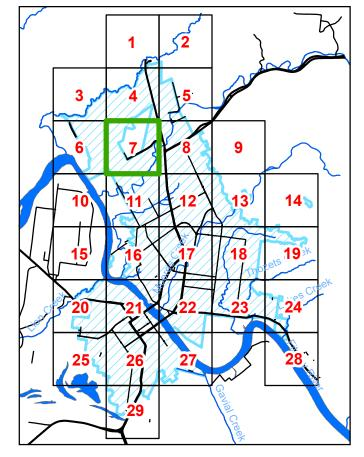
1:15,000











# Map 7

Joins Map 8

## Legend

Reticulated Water Service Area

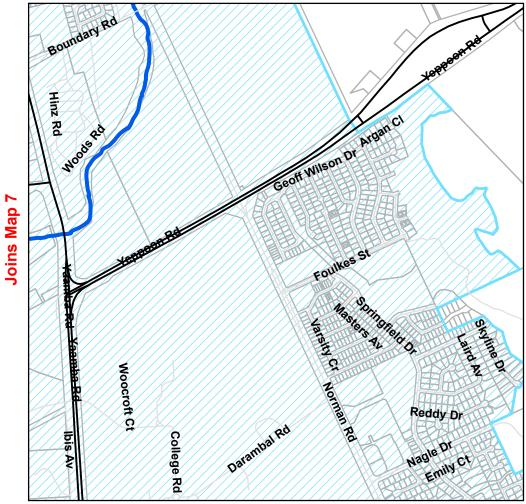
1:15,000



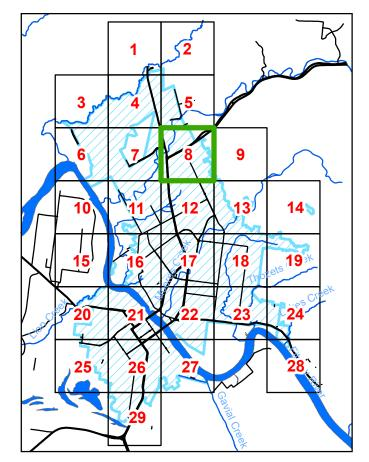








Joins Map 12



Joins Map 9

## Legend



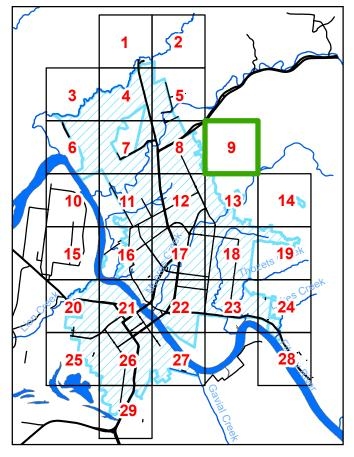
Reticulated Water Service Area







Joins Map 13



## Legend

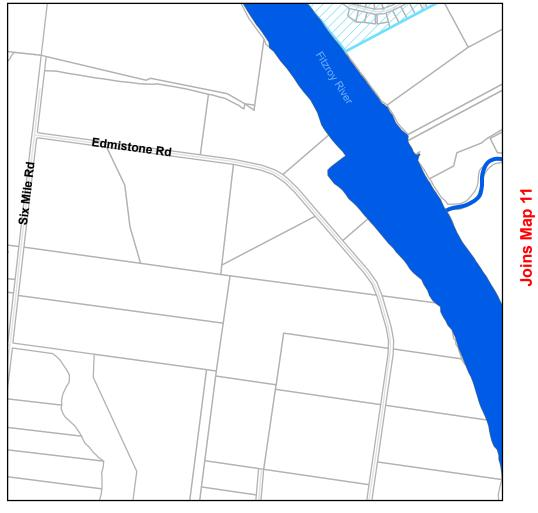


Reticulated Water Service Area

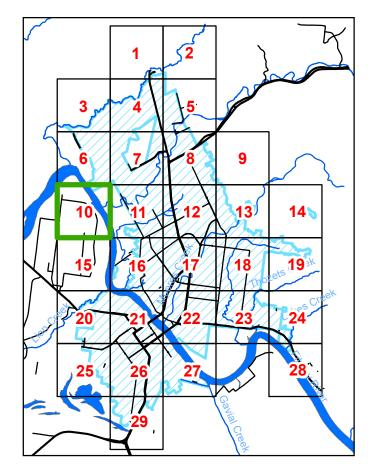








Joins Map 15



## Legend

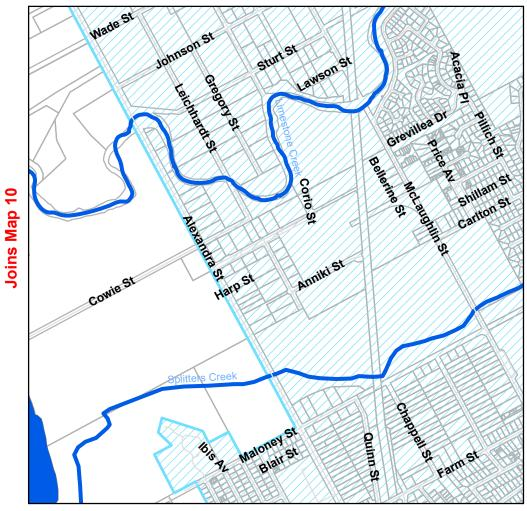


Reticulated Water Service Area

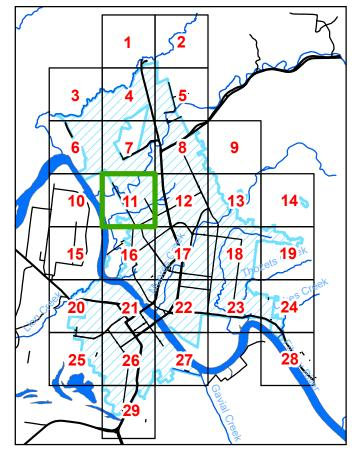
1:15,000







Joins Map 16



# **Map 11**

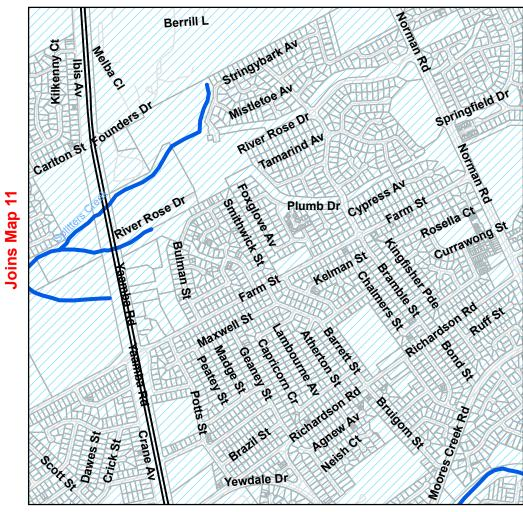
Joins Map 12

## Legend

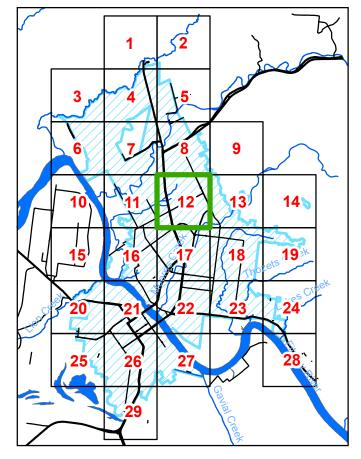








Joins Map 17



## **Map 12**

Joins Map 13

#### Legend



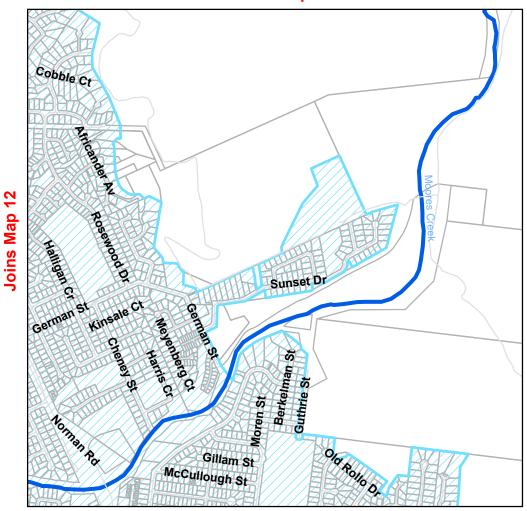
Reticulated Water Service Area

Copyright protects this publication. Reproduction by whatever means is prohibited without prior written permission of the Chief Executive Officer, Rodohampton Regional Council. Rodohampton Regional Council will not be held liable under an incrumstances in connection with or arising out of the use of this data nor does it warrant that the data is error free. An purpures should be directed to the Customer Service Centre, Rodohampton Regional Council or telephone 1300 22 55 77. Th Digital Cadastral DataBase is current as at June 2020.

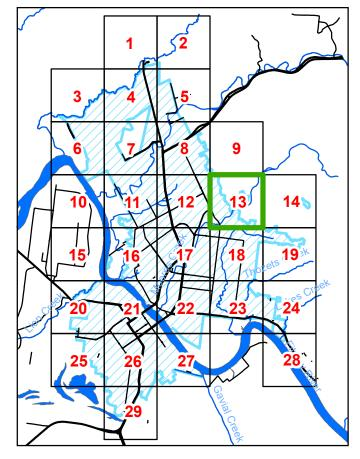
The State Covernment of Queenstand (Opet of Matural Resources and Mines) 2020.







Joins Map 18



# Map 13

Joins Map 14

## Legend

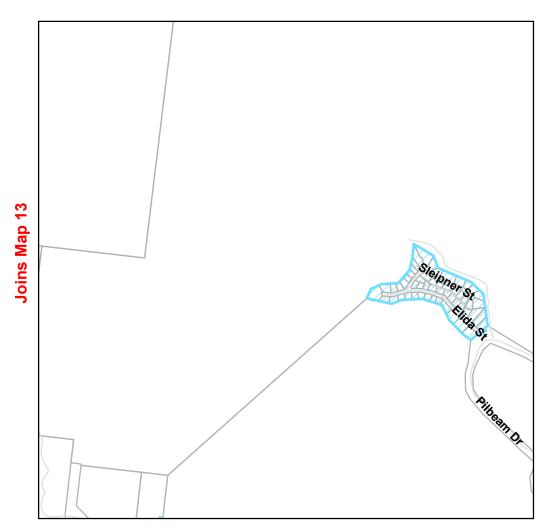


Reticulated Water Service Area

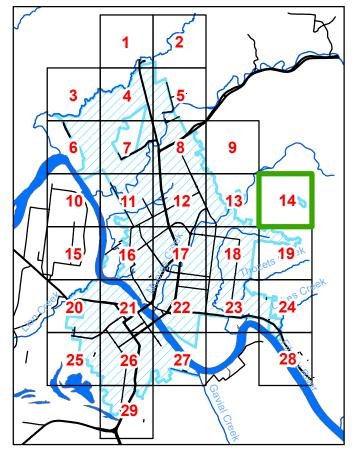
1:15,000







Joins Map 19



## Legend



Reticulated Water Service Area

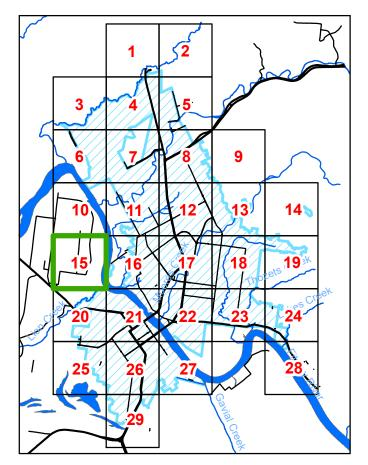








Joins Map 20



Joins Map 16

## Legend



Reticulated Water Service Area

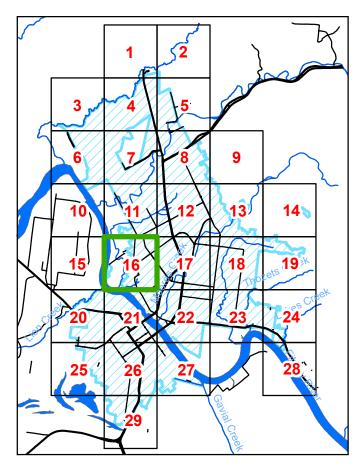
1:15,000





Joins Map 17

Joins Map 21



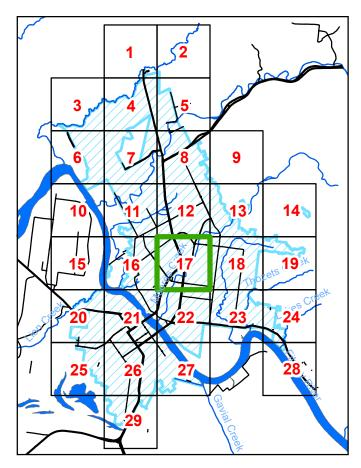
## Legend

Reticulated Water Service Area





Joins Map 22



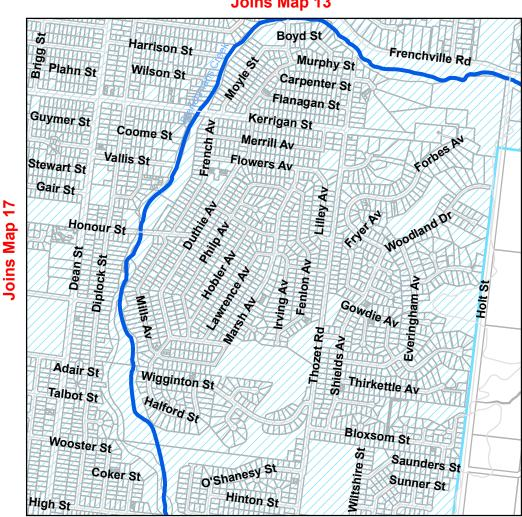
Joins Map 18

## Legend

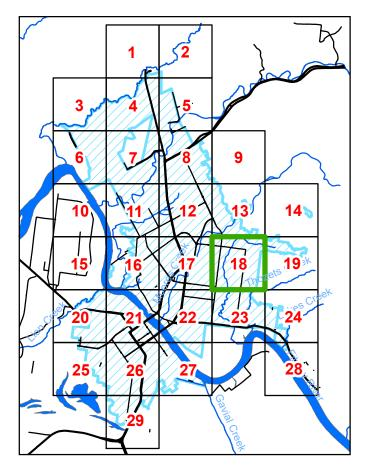


Reticulated Water Service Area





Joins Map 23



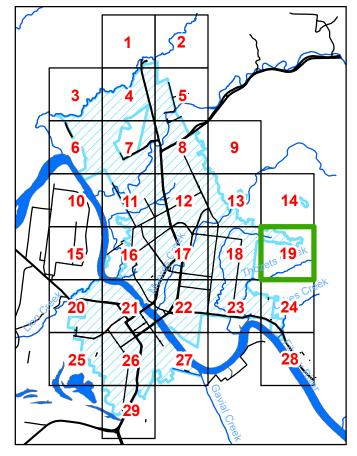
## Legend







Joins Map 24



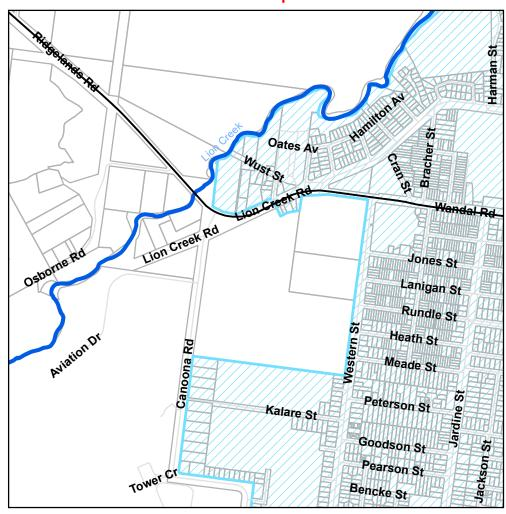
# **Map 19**

## Legend

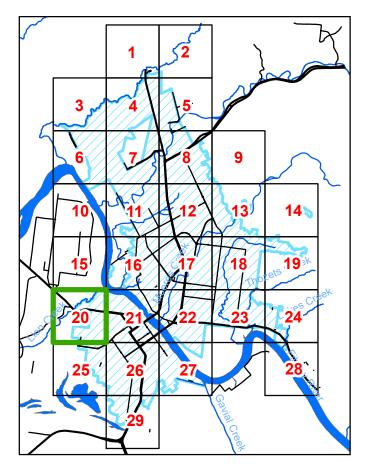


Reticulated Water Service Area





Joins Map 25



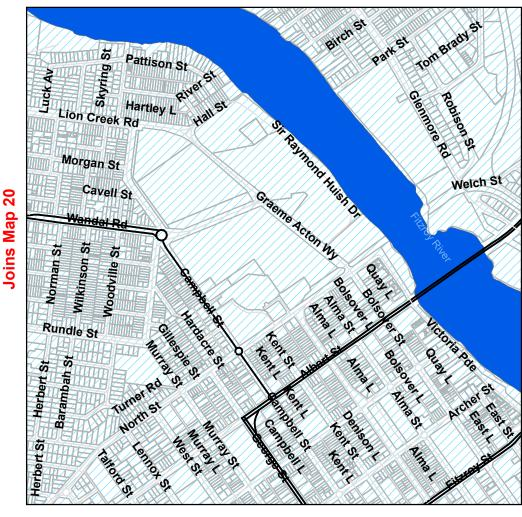
## Legend

Reticulated Water Service Area

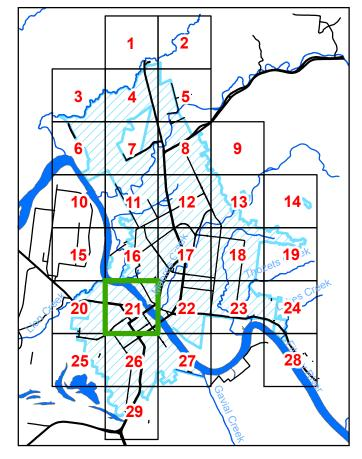
1:15,000







Joins Map 26



# **Map 21**

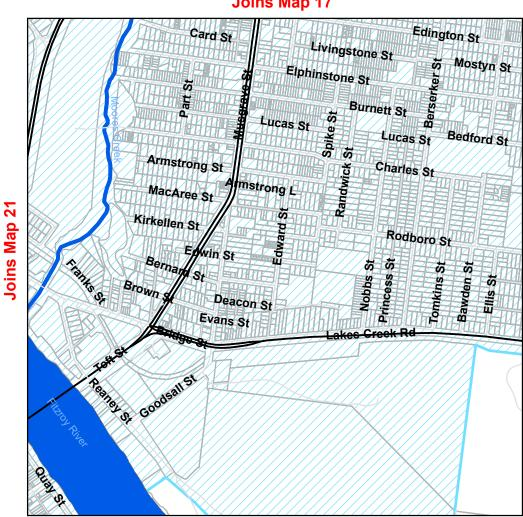
Joins Map 22

## Legend

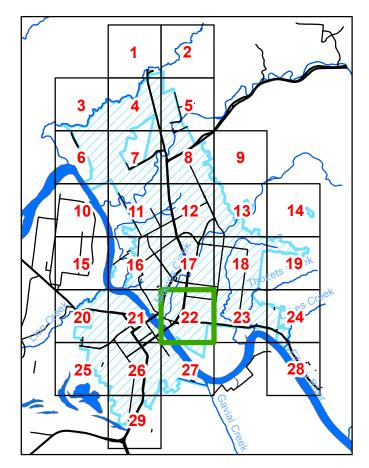


Reticulated Water Service Area





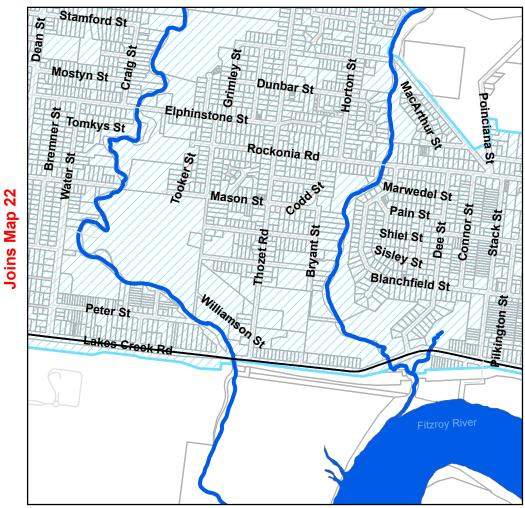
Joins Map 27



## Legend







# 13 145 19

# **Map 23**

Joins Map 24

## Legend

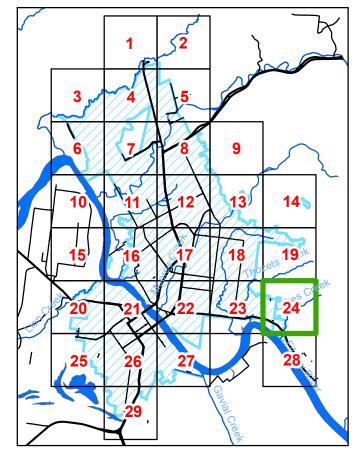








Joins Map 28



# Map 24

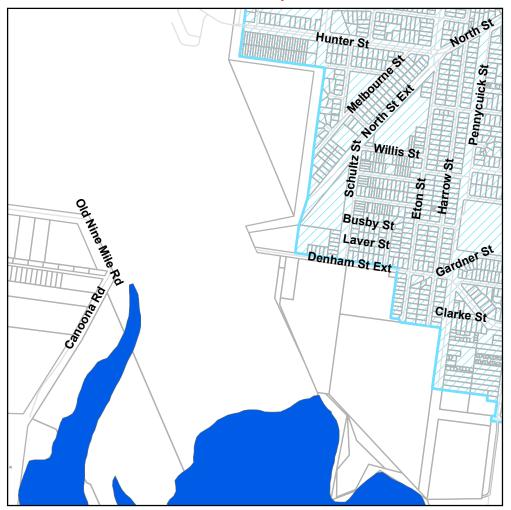
## Legend











# 13 145 19

# **Map 25**

Joins Map 26

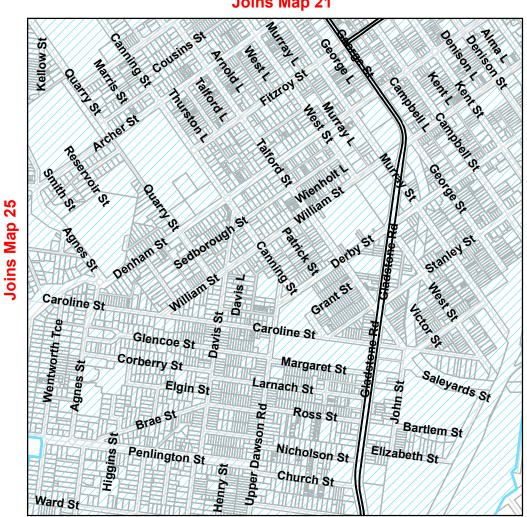
## Legend



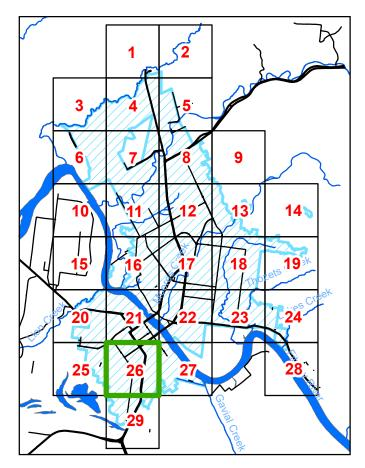
Reticulated Water Service Area



1:15,000



Joins Map 29



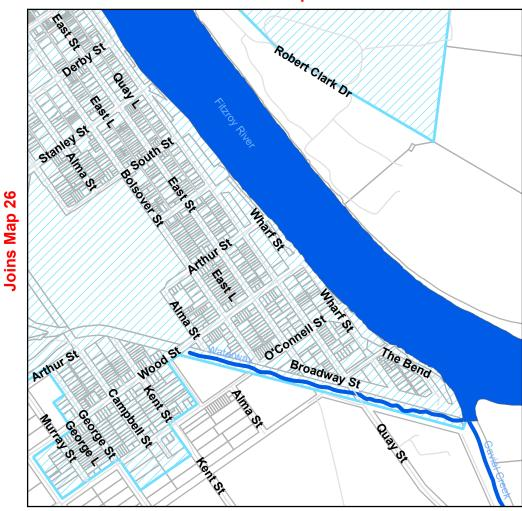
## Legend

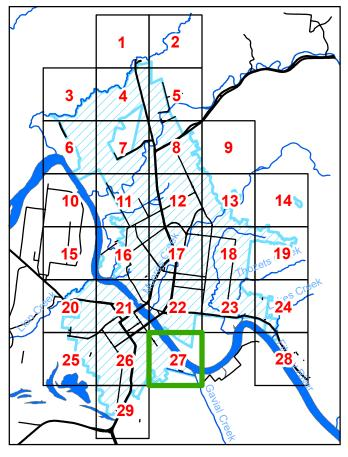
Reticulated Water Service Area











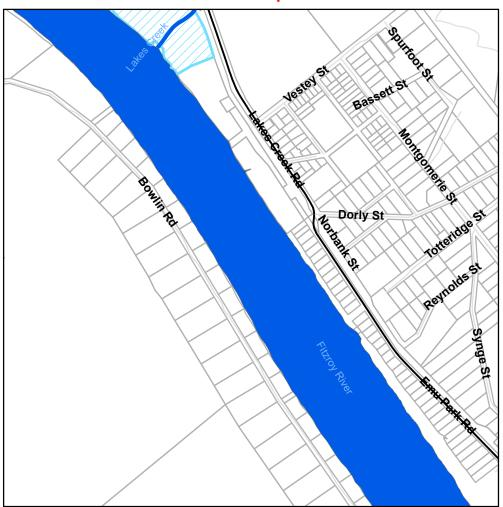
## Legend

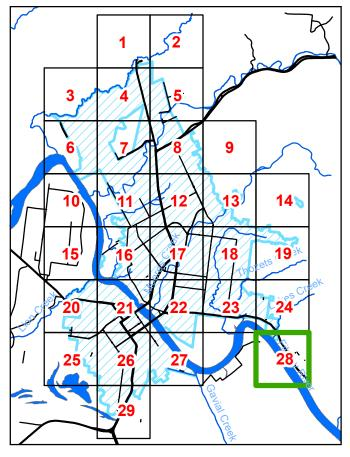


Reticulated Water Service Area









# Map 28

## Legend

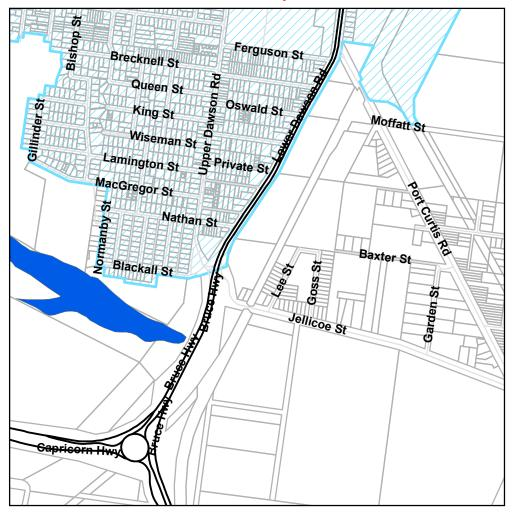


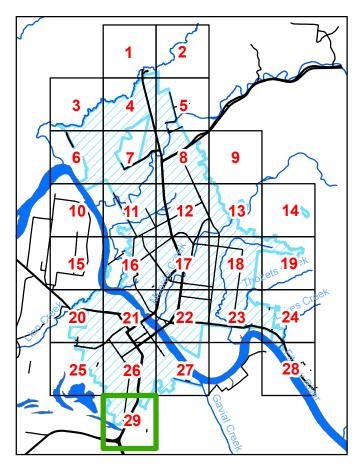
Reticulated Water Service Area

1:15,000









# **Map 29**

## Legend



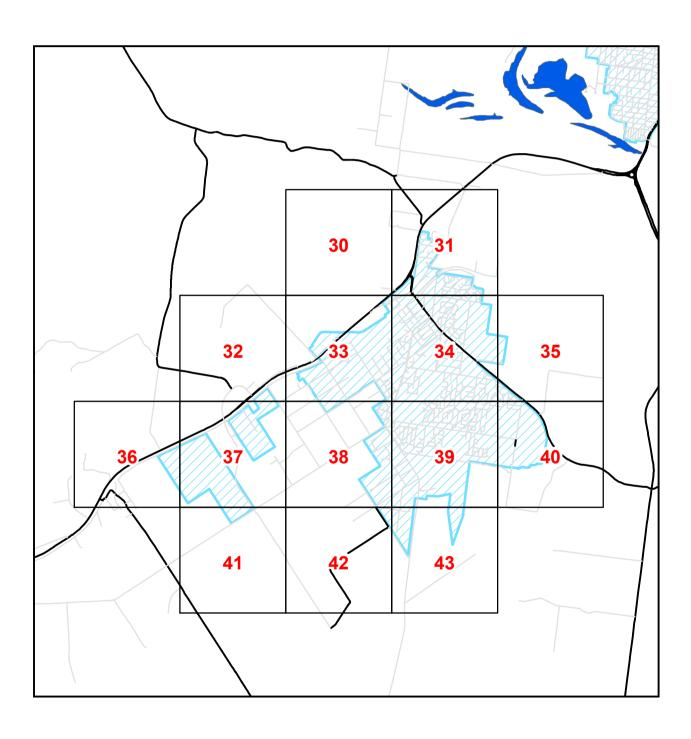
Reticulated Water Service Area

1:15,000



# Gracemere Reticulated Water Service Area

# Map Series

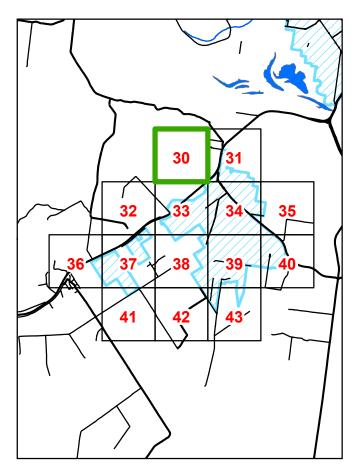








Joins Map 33



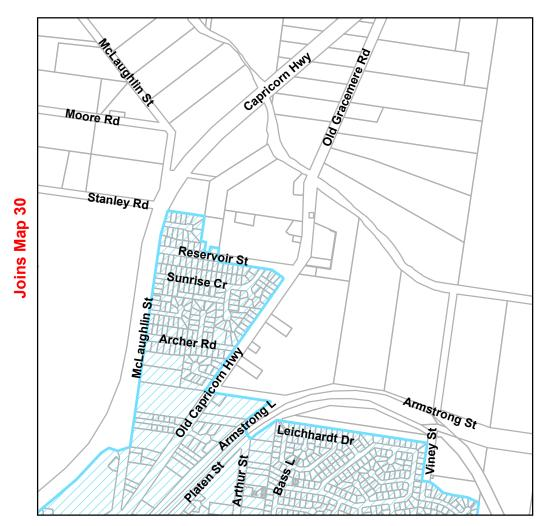
Joins Map 31

## Legend

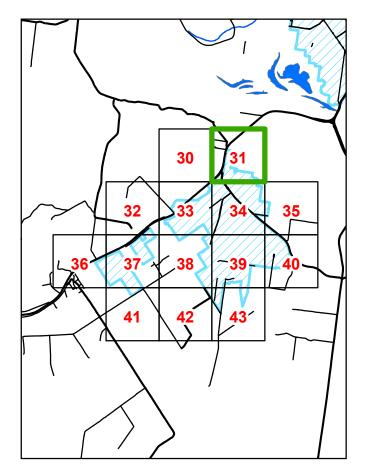
Reticulated Water Service Area







Joins Map 34



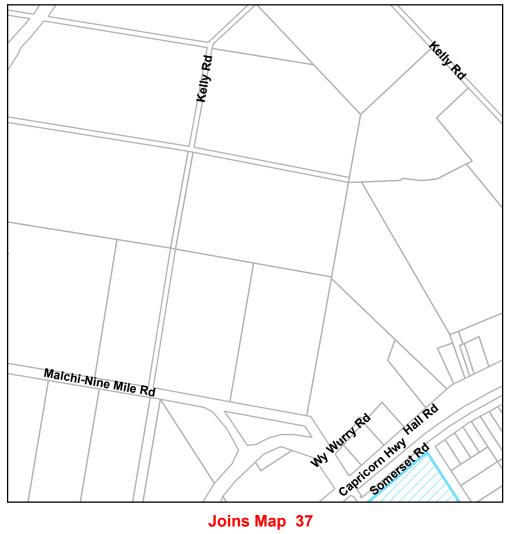
## Legend



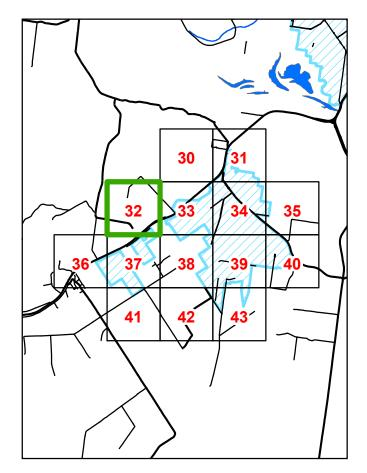
Reticulated Water Service Area







Joins Map 37



Joins Map 33

## Legend



Reticulated Water Service Area

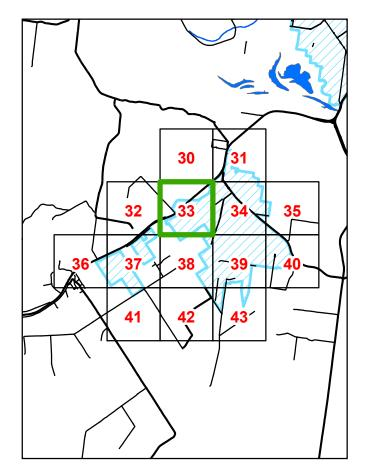
1:15,000







Joins Map 38



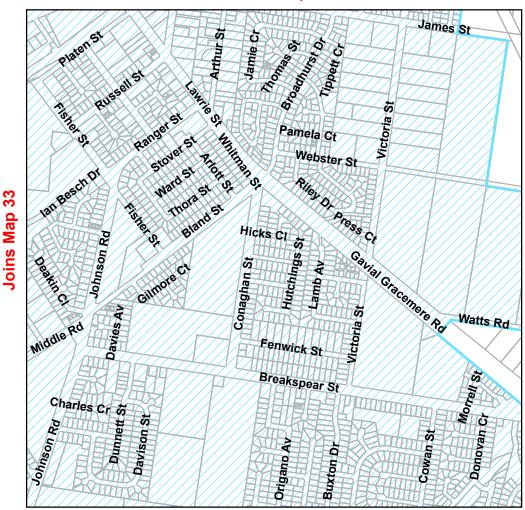
Joins Map 34

## Legend

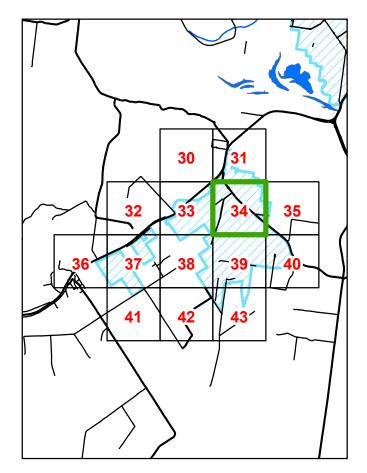
Reticulated Water Service Area







Joins Map 39



# **Map 34**

Joins Map 35

## Legend



Reticulated Water Service Area

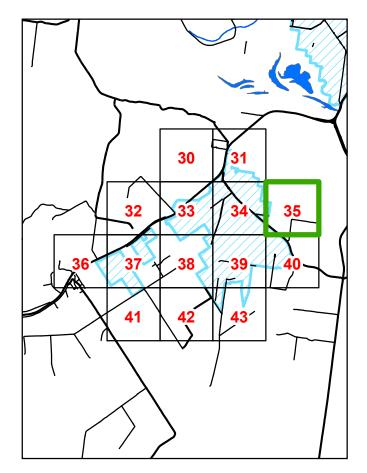
1:15,000







Joins Map 40



# Legend

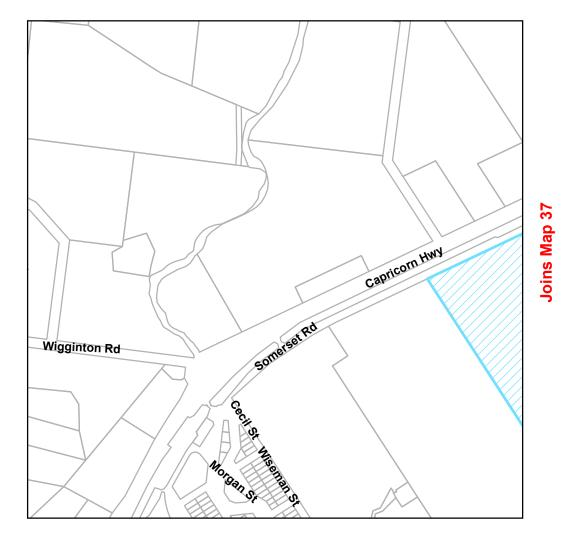


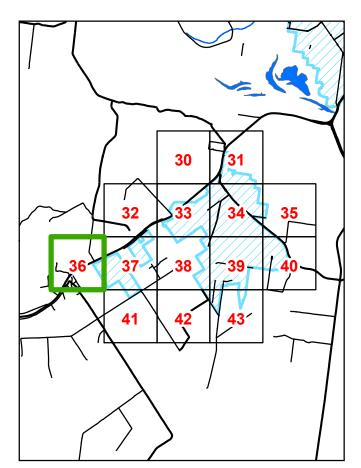
Reticulated Water Service Area

1:15,000









# Legend



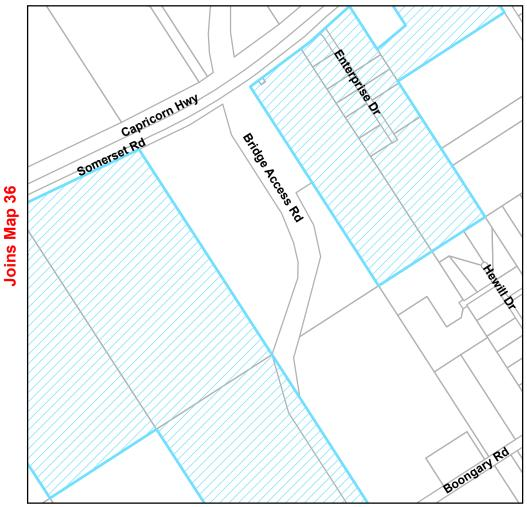
Reticulated Water Service Area

1:15,000

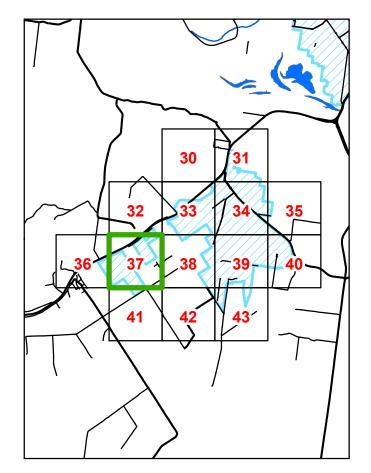








Joins Map 41



Joins Map 38

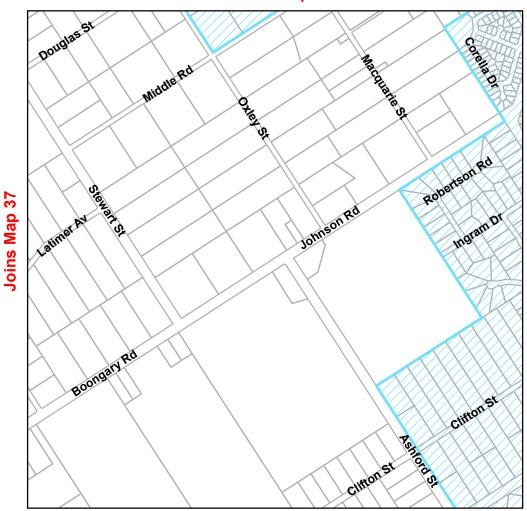
#### Legend



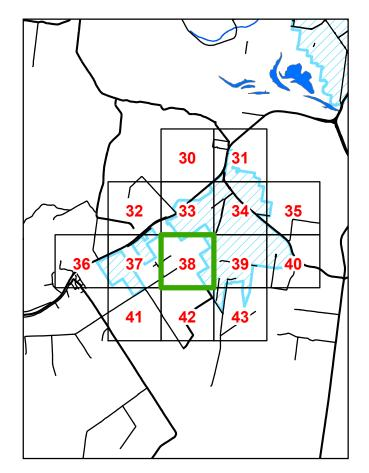
Reticulated Water Service Area







Joins Map 42



# Map 38

Joins Map 39

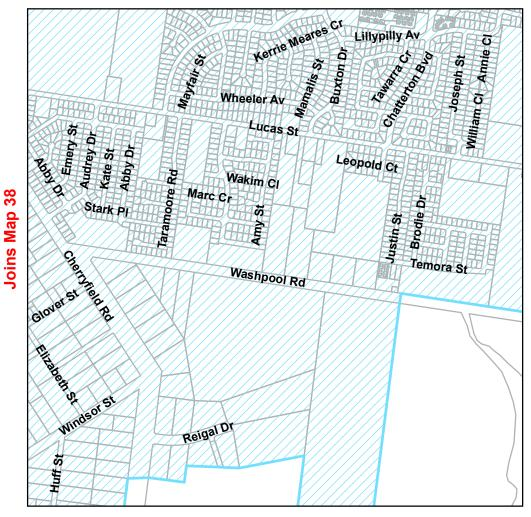
#### Legend



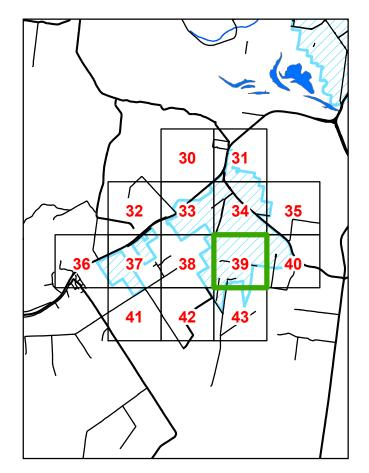
Reticulated Water Service Area







Joins Map 43



# **Map 39**

Joins Map 40

#### Legend

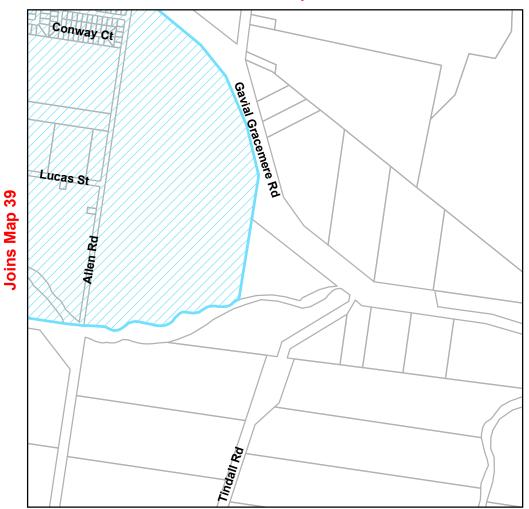


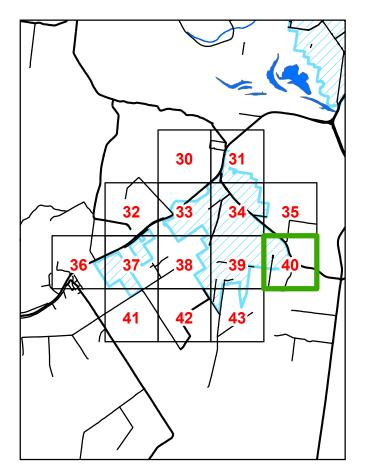
Reticulated Water Service Area

1:15,000









# Map 40

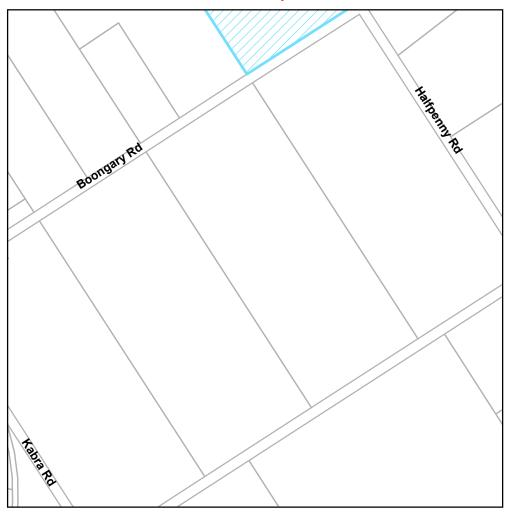
#### Legend



Reticulated Water Service Area







# **30**

# Map 41

Joins Map 42

# Legend



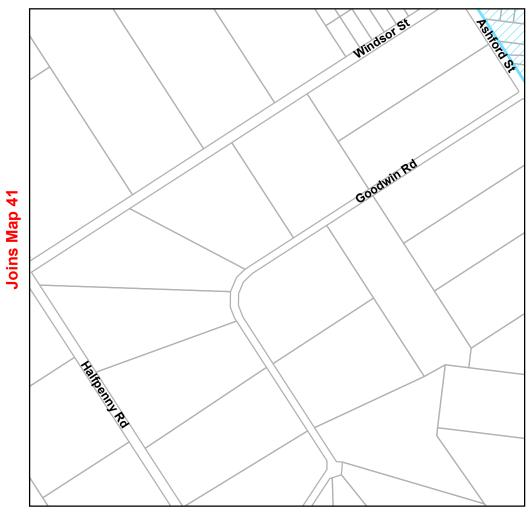
Reticulated Water Service Area

1:15,000









# **30**

# **Map 42**

Joins Map 43

# Legend

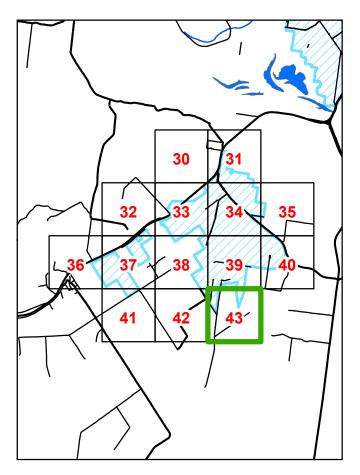


Reticulated Water Service Area









# Map 43

# Legend



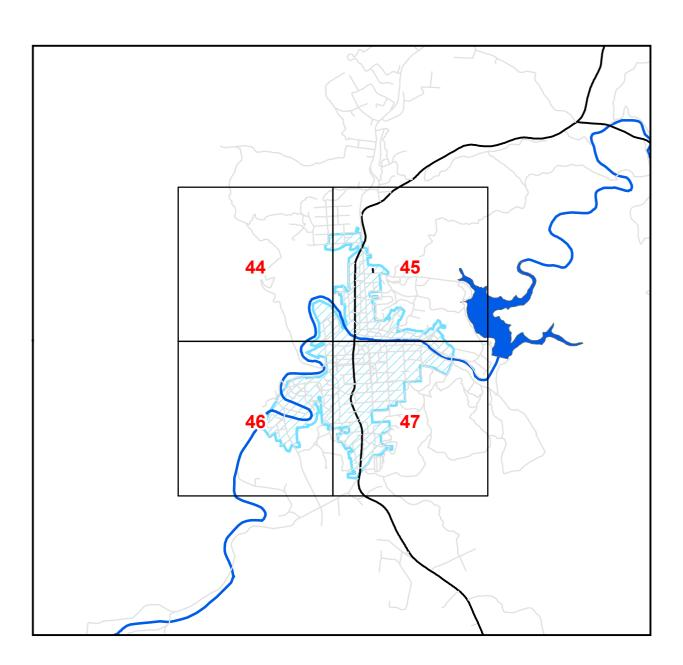
Reticulated Water Service Area

1:15,000



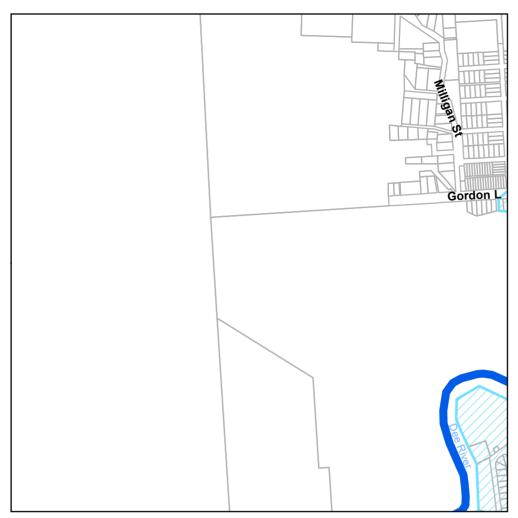
# Mount Morgan Reticulated Water Service Area

# Map Series

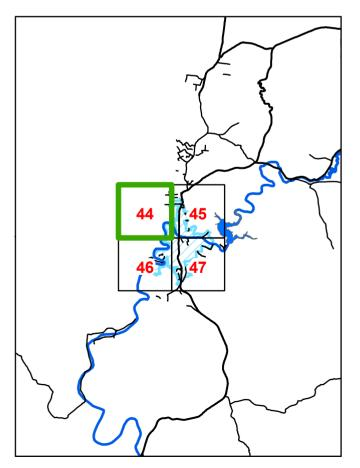








Joins Map 46



Joins Map 45

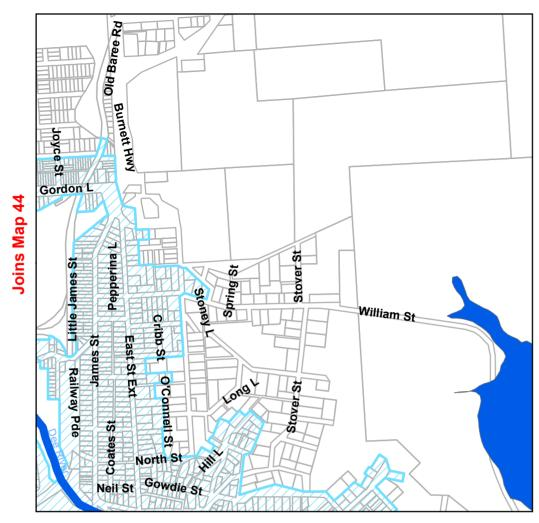
# Legend



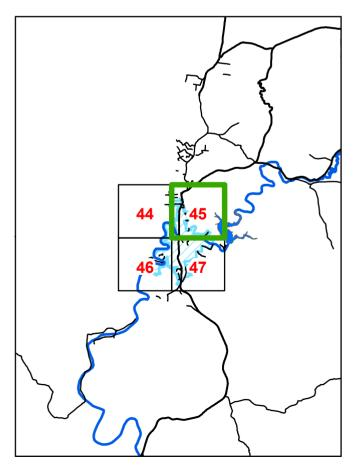
Reticulated Water Service Area







Joins Map 47



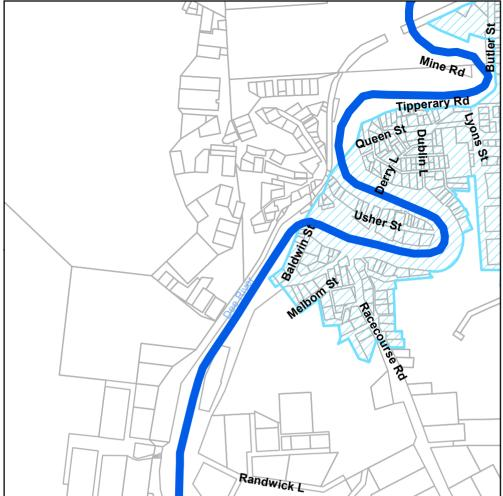
#### Legend



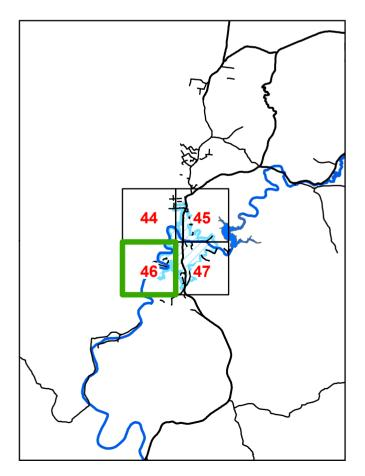
Reticulated Water Service Area







Joins Map 47



# Map 46

#### Legend

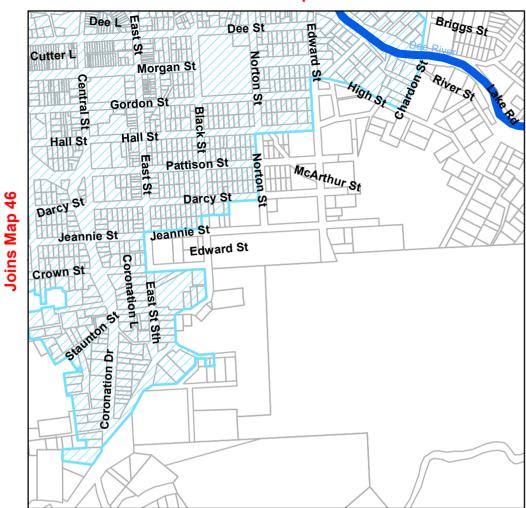


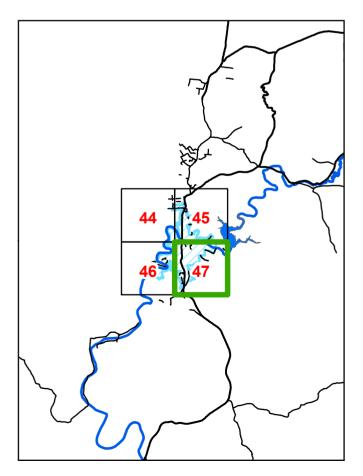
Reticulated Water Service Area

1:15,000









# **Map 47**

#### Legend



Reticulated Water Service Area

