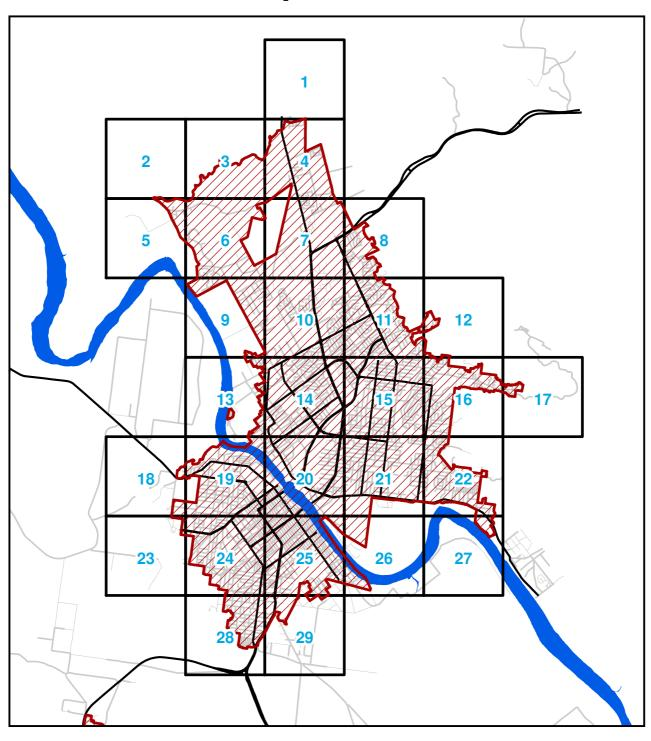
#### Rockhampton Reticulated Sewer Service Area

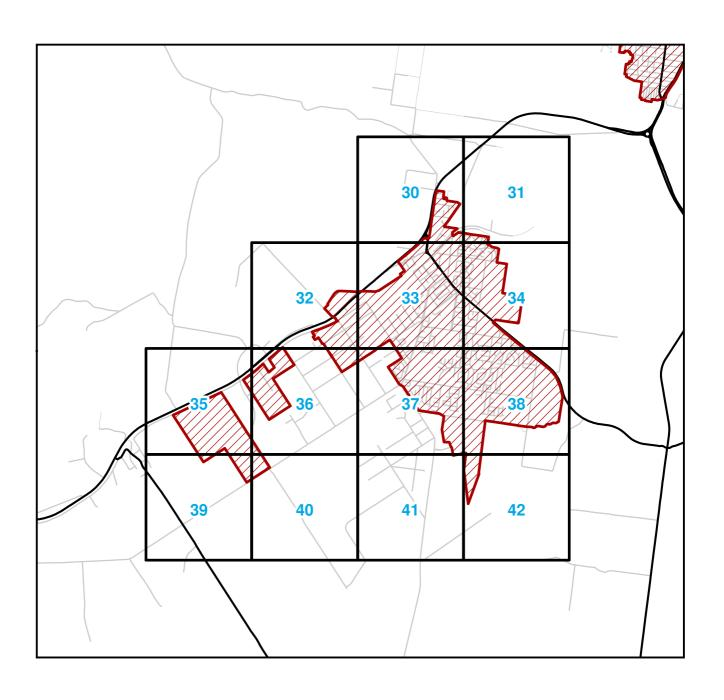
#### Map Series





#### Gracemere Reticulated Sewer Service Area

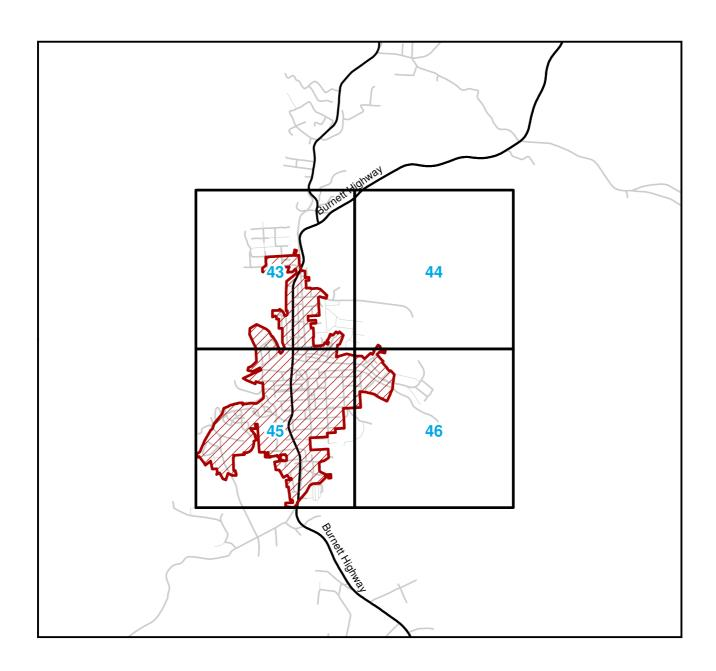
#### Map Series






#### Mount Morgan Reticulated Sewer Service Area

#### Map Series

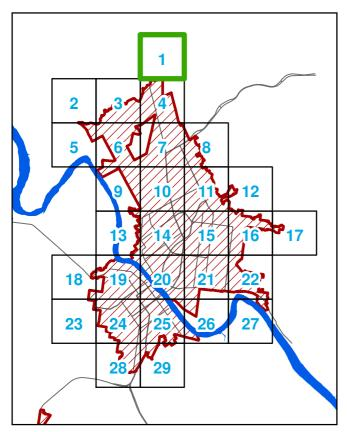


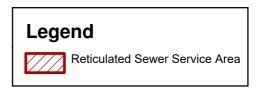






Joins Map 4

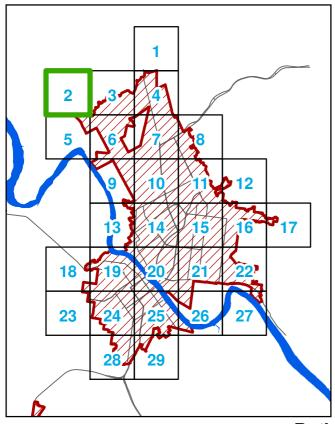








#### Joins Map 5

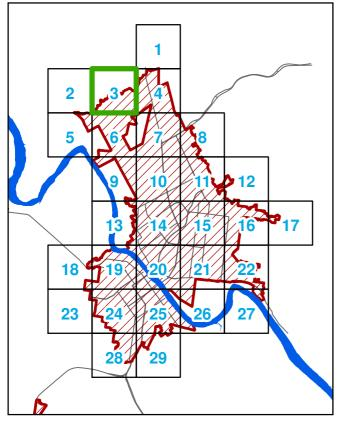


#### Map 2

#### Legend Reticulated Sewer Service Area








#### Map 3

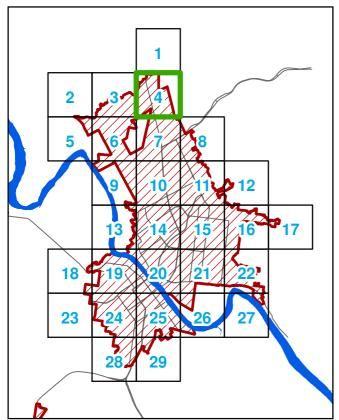
Joins Map 4



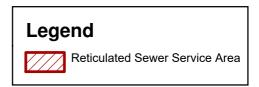








#### Map 4

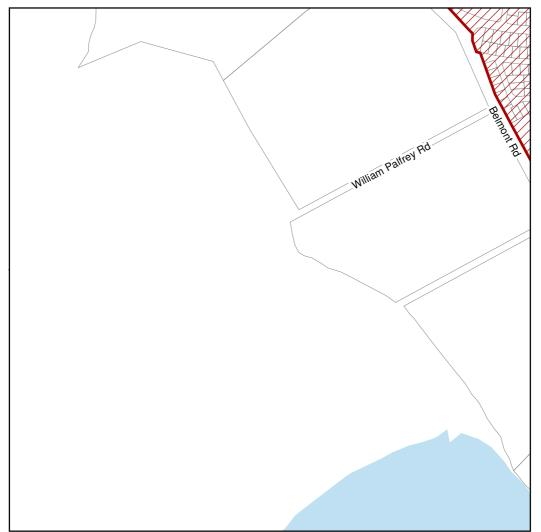


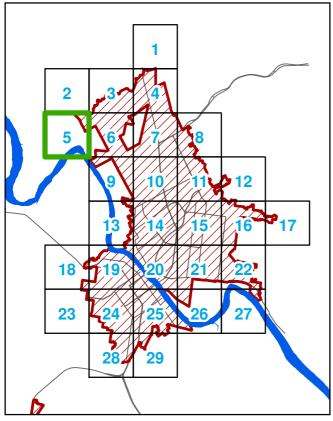
Copyright protests this publication. Reproduction by whatever means is prohibited without prior written permission of the Ordiel Executive Officer, Rechampton Regional Council. More Rochampton Regional Council will not be held liable under any circumstances in connection with or arising out of the use of this data nor does it warrant that the data is error free. Any quiries should be directed to the Countern Service Centre, Rochampton Regional Council or telephone 1300 22:55.77. The Digital Cadestral DataBase is current as at June 2017. Or The State Government of Coversidant (Dept. of Natural Resources and Mines) 2017.












Joins Map 6



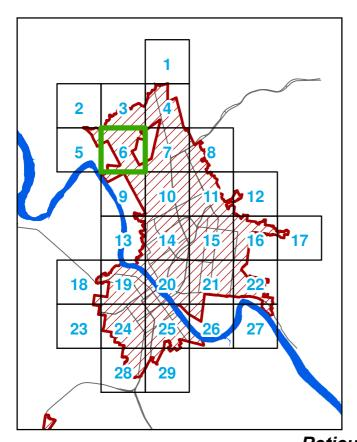
Copyright protests this publication. Reproduction by whatever means is prohibilited without prior written permission of the Chief Executive Officer, Rockhampton Regional Council will not be held liable under any circumstances in connection with or arising out of the use of this data nor does it warrant that the data is error free. Any quiries should be directed to the Customer Service Centre, Rockhampton Reploral Council or telephone 1300 22:55.77. The Digital Cadastral DataBase is current as at June 2017. O'The Statte Government of Cuserstand (Dept. of Natural Resources and Mines) 2017.







Joins Map 9





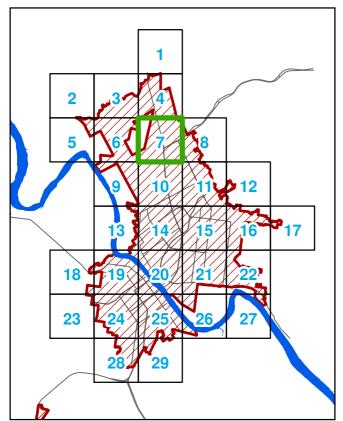
Copyright protects this publication. Reproduction by whatever means is prohibited without prior written permission of the Ordel Executive Officer, Rochampton Regional Council. Win or be held liable under any circumstances in connection with or arising out of the use of this data nor does it warrant that the data is error free. Any queries should be directed to the Customer Service Centre, Rochampton Reponal Council or telephone 1300 22:55.77. The Digital Cadastral DataBase is current as at June 2017. O'The State Government of Ouependand (Dept. of Natural Resources and Mines) 2017.







Joins Map 10

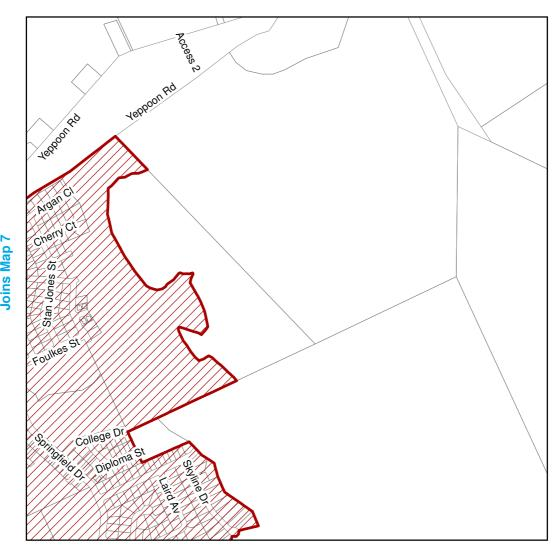


Joins Map 8

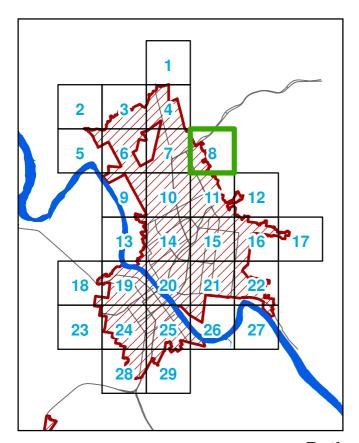








Joins Map 11





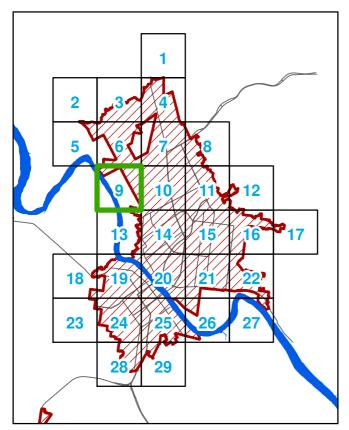








Joins Map 13



Joins Map 10

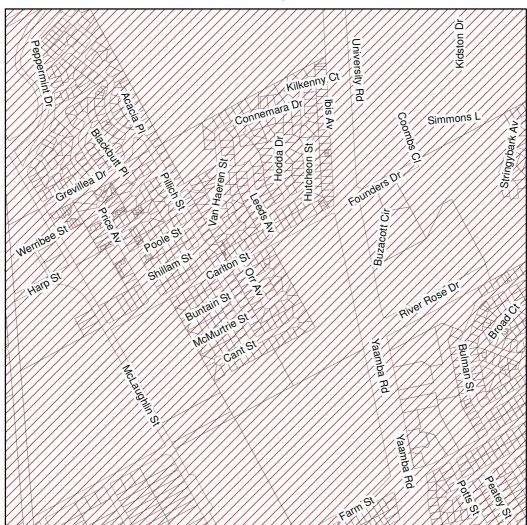


1:11,365

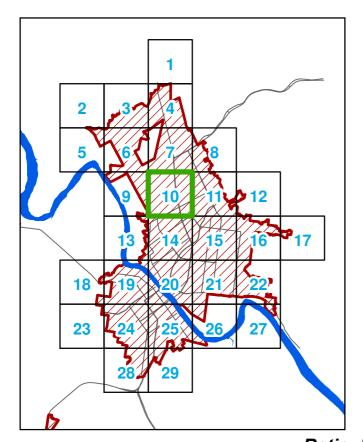








Joins Map 14



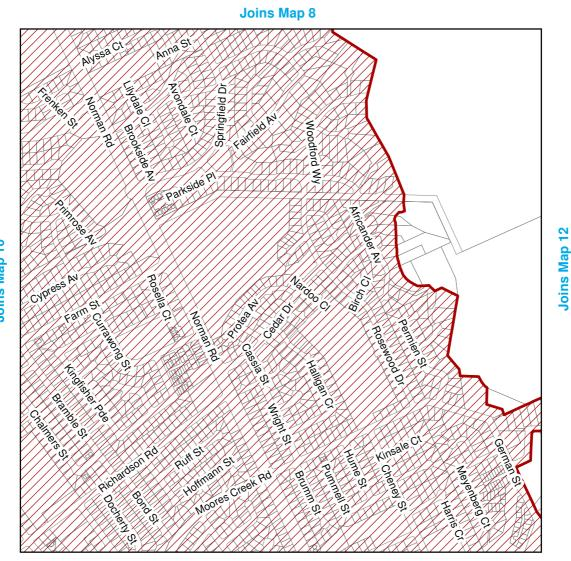
Joins Map 11



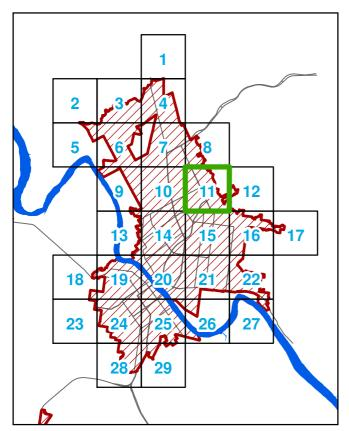








Joins Map 15



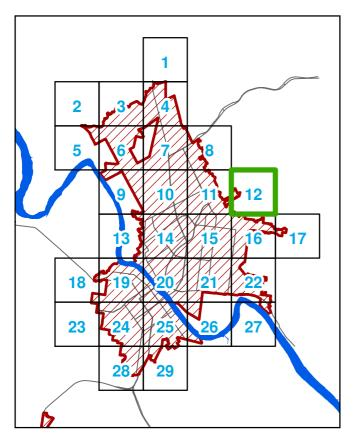


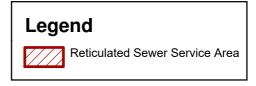






Joins Map 16



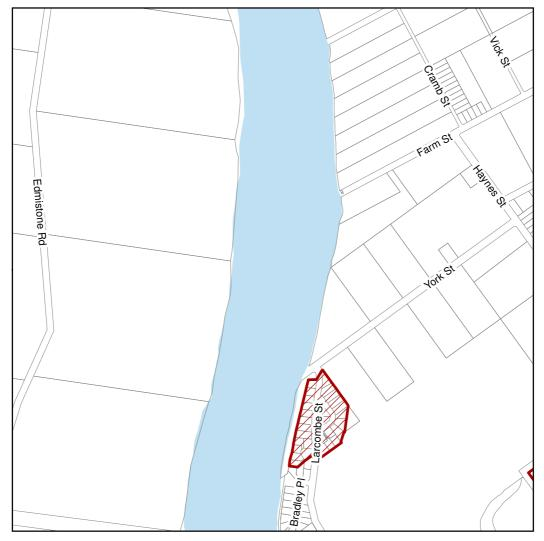


Copyright protests this publication. Reproduction by whatever means is prohibilited without prior written permission of the Chief Executive Officer, Rockhampton Regional Council will not be held liable under any circumstances in connection with or arising out of the use of this data nor does it warrant that the data is error free. Any quiries should be directed to the Customer Service Centre, Rockhampton Reploral Council or telephone 1300 22:55.77. The Digital Cadastral DataBase is current as at June 2017. O'The Statte Government of Cuserstand (Dept. of Natural Resources and Mines) 2017.

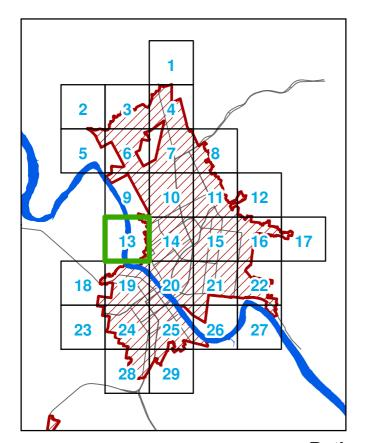




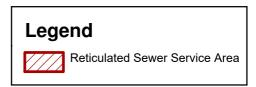




Joins Map 19



Joins Map 14



1:11,365



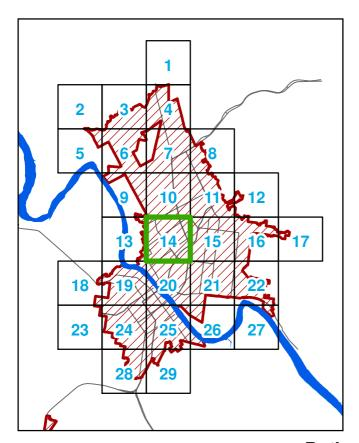




Stenlake Av Mungaria Dr Menzies St Mode's Clear Ho

Joins Map 20

Ludgate St



#### **Map 14**

Joins Map 15

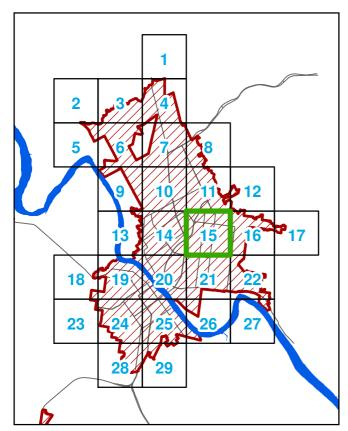






Joins Map 11		
Signal of the state of the stat	Hyde St	Schmidt St
	Cruikshank St	Harrison St
	Plahn St	Wilson St
Rickart St	Kerrigan St	50
/	Guymer St	**************************************
\\\\\\\\\\\\\\\\\\\\\\\\\\\\\\\\\\\\\\	Housden St	Coome St
Moores	Stewart St	Vallis St
	Gair St	Limpus St
at the state of th	Dean	Limpus St
lamanca w w		Honour St
11 to 11 18 21 18 18 18 18 18 18 18 18 18 18 18 18 18	Alam Dr.	
Robinson St	Robinson St	{
	Sim	
in i	Simpson St	S Mills Av
	Ö Adair St	Wigginton St
		XX/// <i>XXXXXXXXXXXXXXXXXXXXXXXXXXXXXXXX</i>

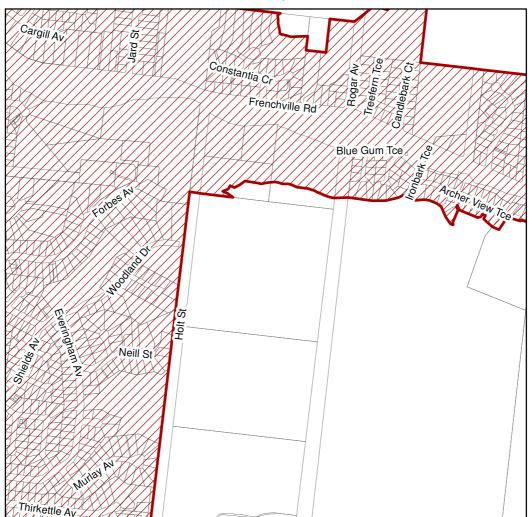
Joins Map 21



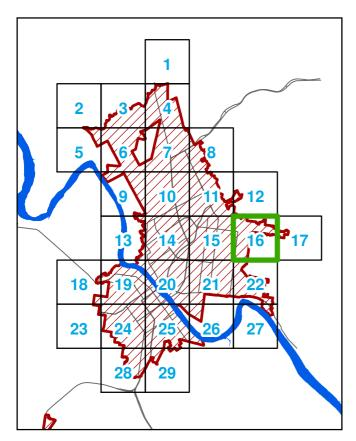
#### Legend Reticulated Sewer Service Area








Joins Map 22



#### **Map 16**

Joins Map 17



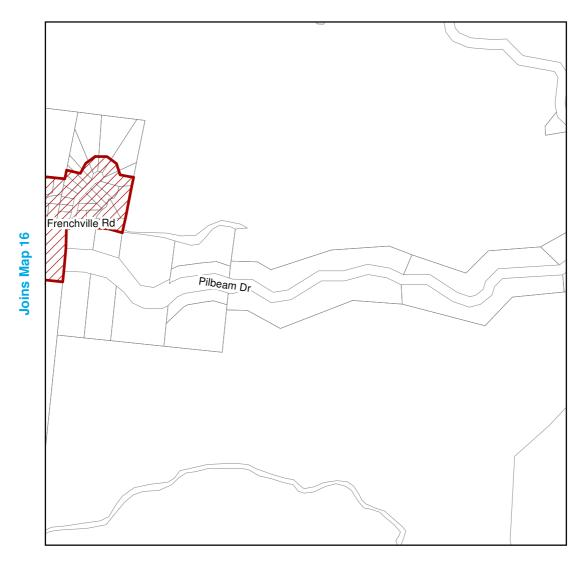
Copyright protects this publication. Reproduction by whatever means is prohibilited without prior written permission of the file Executive Officer, Rochampton Regional Council will not be held liable under an oricumstances in connection with or arising out of the use of this data nor does it warrant that the data is error free. An queries should be directed to the Customer Service Centre, Rockhampton Regional Council or telephone 1300 22 55 77. The Digital Cadastral DataBase is current as at June 2017.

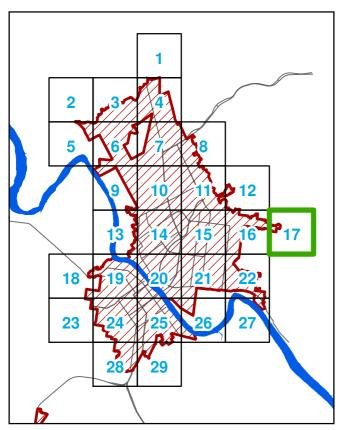
O'The State Coverment of Cusendand (Dept of Natural Resources and Mines) 2017.

The State Government of Queensland (Dept. of Natural Resources and Mines) 2017 All other data @ Rockhampton Regional Council 2017.











Copyright protests this publication. Reproduction by whatever means is prohibilited without prior written permission of the Chief Executive Officer, Rockhampton Regional Council will not be held liable under any circumstances in connection with or arising out of the use of this data nor does it warrant that the data is error free. Any quiries should be directed to the Customer Service Centre, Rockhampton Reploral Council or telephone 1300 22:55.77. The Digital Cadastral DataBase is current as at June 2017. O'The Statte Government of Cuserstand (Dept. of Natural Resources and Mines) 2017.

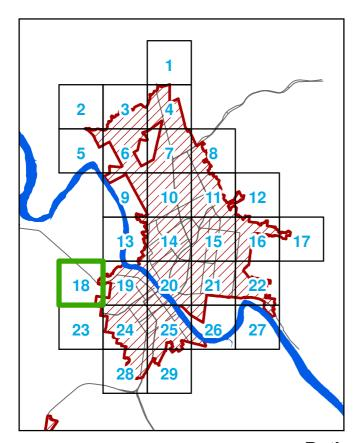









Joins Map 23

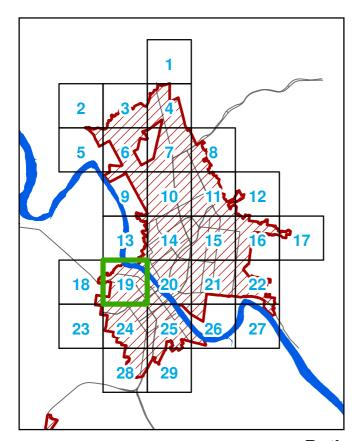









Joins Map 24



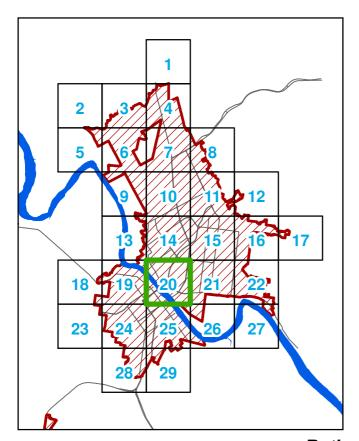








Joins Map 25



#### **Map 20**





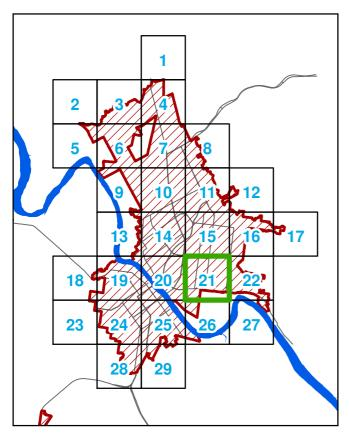








Joins Map 26



Joins Map 22

#### Legend Reticulated Sewer Service Area

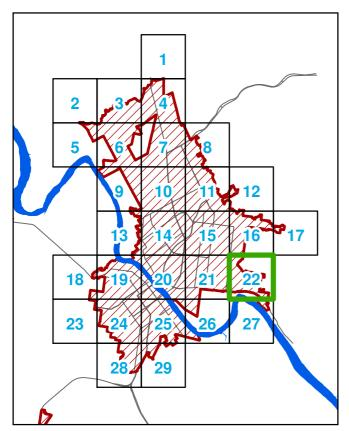









Joins Map 27





1:11,365







## **3**17 18

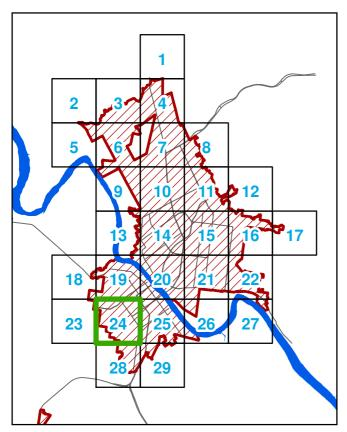
#### **Map 23**







Joins Map 28



#### Legend Reticulated Sewer Service Area

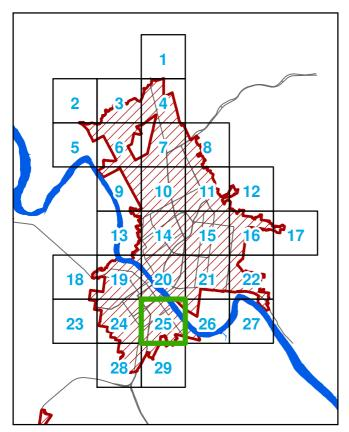






Caroline St

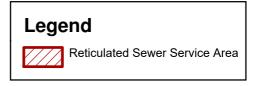
Joins Map 29



Saleyards St

#### **Map 25**

Joins Map 26











# 1 2 3 4 5 6 7 8 9 10 11 12 13 14 15 16 17 18 19 20 21 22 23 24 25 26 27 28 29

#### Map 26

Joins Map 27

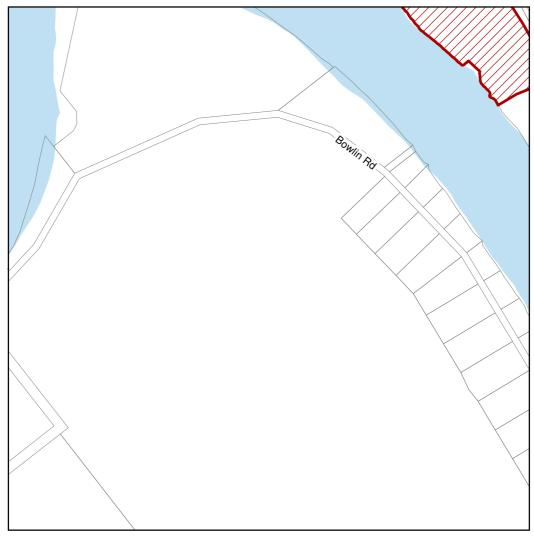


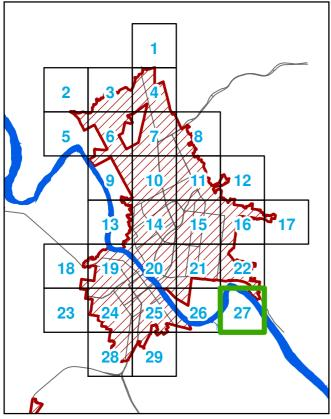
Copyright protests this publication. Reproduction by whatever means is prohibilited without prior written permission of the Chief Executive Officer, Rockhampton Regional Council will not be held liable under any circumstances in connection with or arising out of the use of this data nor does it warrant that the data is error free. Any quiries should be directed to the Customer Service Centre, Rockhampton Reploral Council or telephone 1300 22:55.77. The Digital Cadastral DataBase is current as at June 2017. O'The Statte Government of Cuserstand (Dept. of Natural Resources and Mines) 2017.











#### Legend



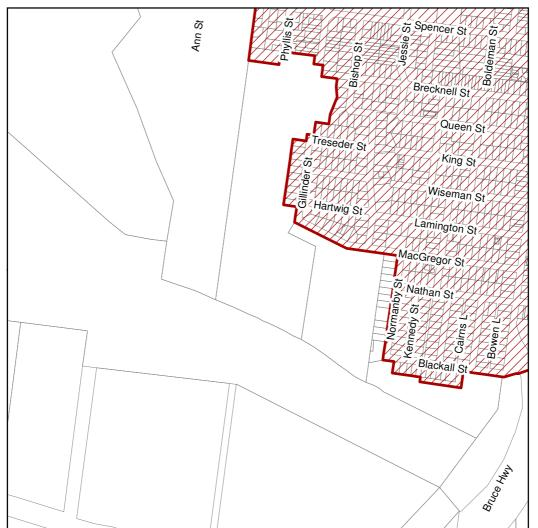
Reticulated Sewer Service Area

Copyright protests this publication. Reproduction by whatever means is prohibited without prior written permission of the Ordiel Executive Officer, Rechampton Regional Council. More Rochampton Regional Council will not be held liable under any circumstances in connection with or arising out of the use of this data nor does it warrant that the data is error free. Any quiries should be directed to the Countern Service Centre, Rochampton Regional Council or telephone 1300 22:55.77. The Digital Cadestral DataBase is current as at June 2017. Or The State Government of Coversidant (Dept. of Natural Resources and Mines) 2017.









### **3**17 18 **23**

#### **Map 28**

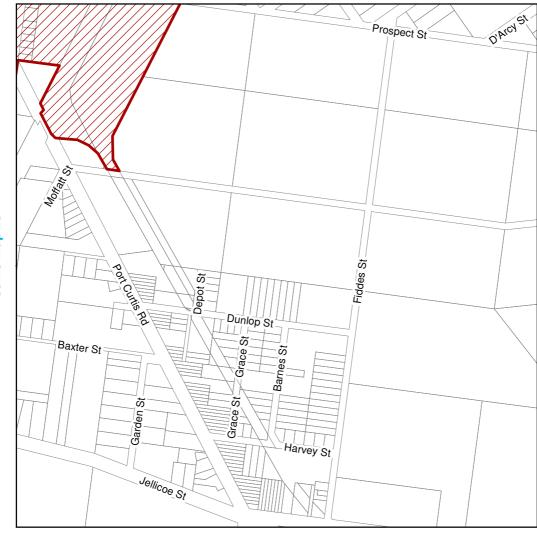
Joins Map 29

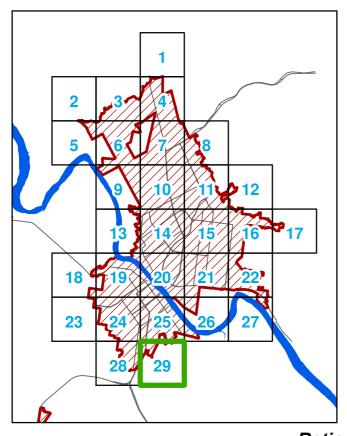
#### Legend Reticulated Sewer Service Area











#### Legend

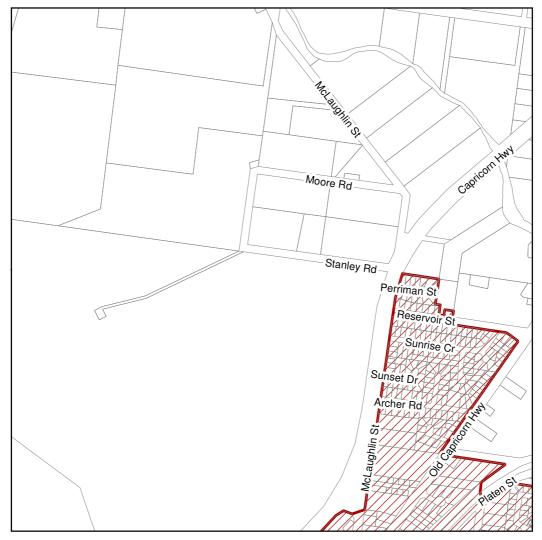


Reticulated Sewer Service Area

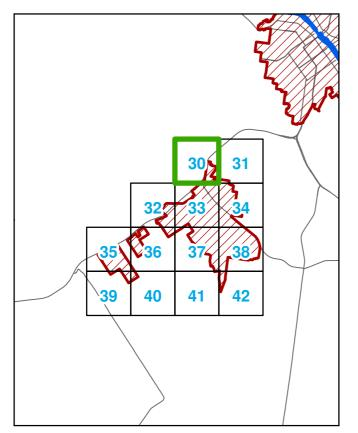








Joins Map 33

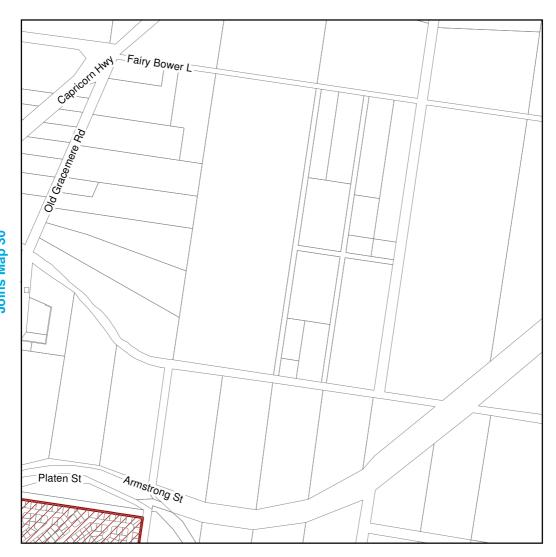




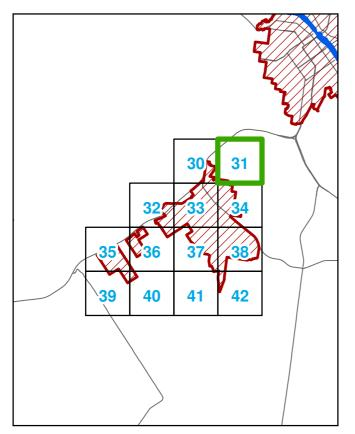
1:15,000







Joins Map 34

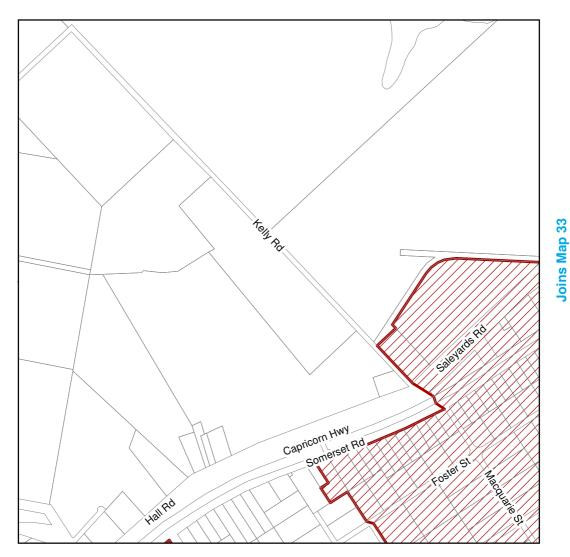




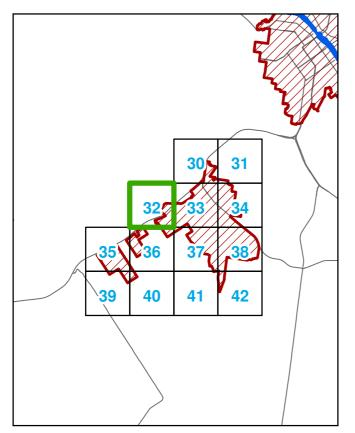
Copyright protests this publication. Reproduction by whatever means is prohabilited without prior written permission of the Ordice Executive Officer, Reoderhappen Regional Council will not be held liable under any circumstances in connection with or arising out of the use of this data nor does it warrant that the data is error free. Any queries should be directed to the Customer Service Centre, Reoderhappen Regional Council or telephone 1300 22 55 77. The Digital Cadastral DataBase is current as at June 2017. O'The State Government of Queenfauld (Dept. of Natural Resources and Mines) 2017.







Joins Map 36



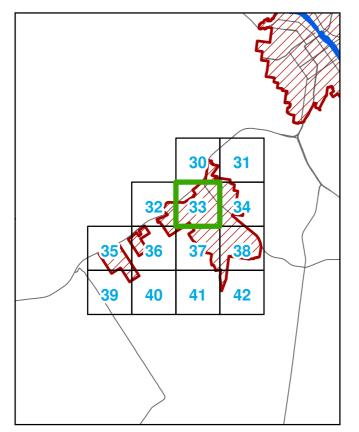


1:15,000





Joins Map 37





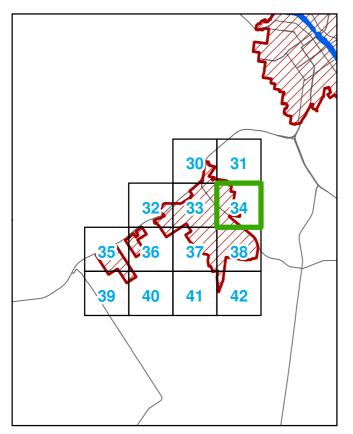




John Oxley Dr James St Violet Dr Watts Rd Sullivan Rd Breakspear St Taaffe Ci

Joins Map 31

Joins Map 38



#### **Map 34**

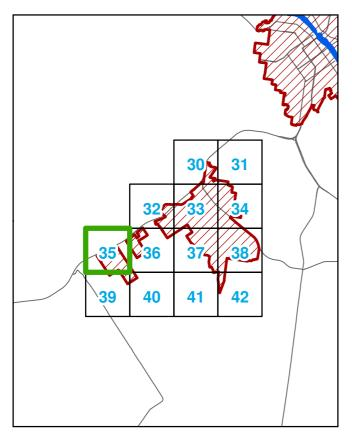








Joins Map 39

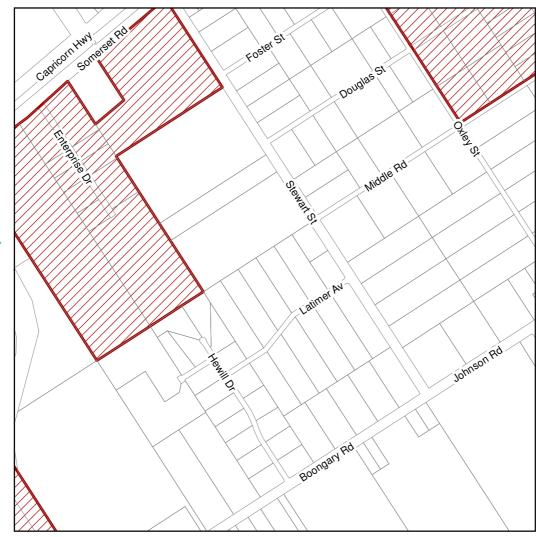




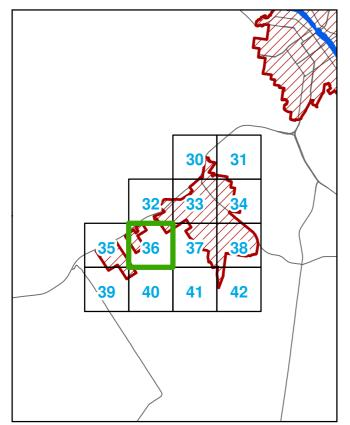








Joins Map 40

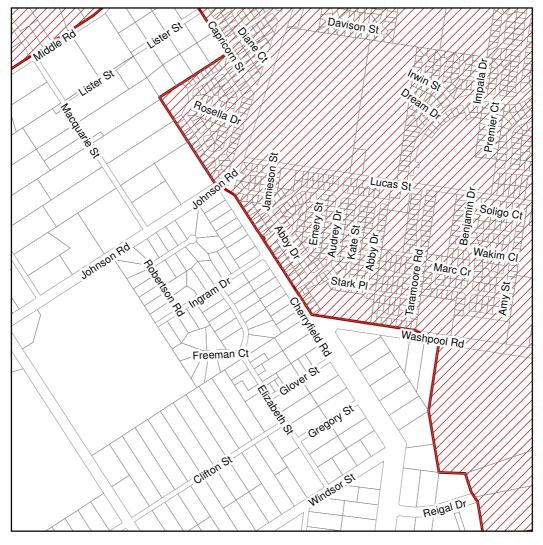


Joins Map 37

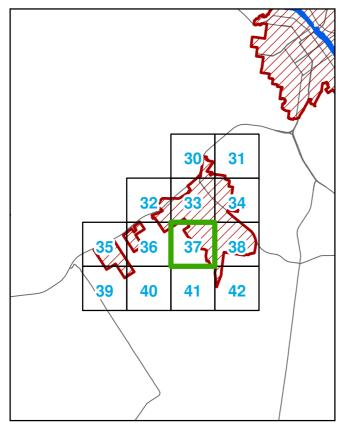


1:15,000





Joins Map 41







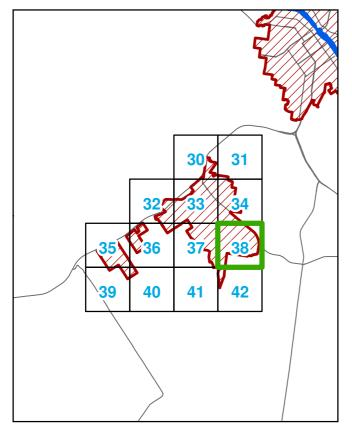








Joins Map 42

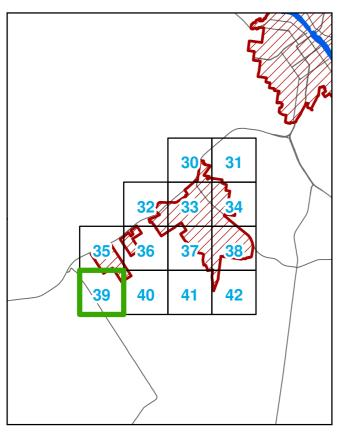










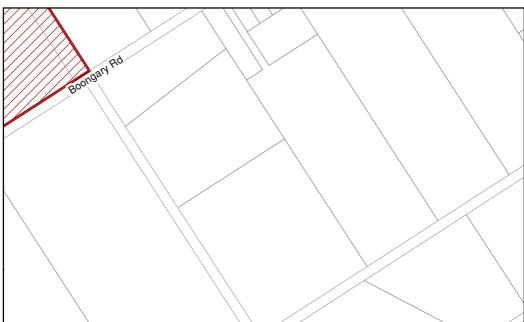


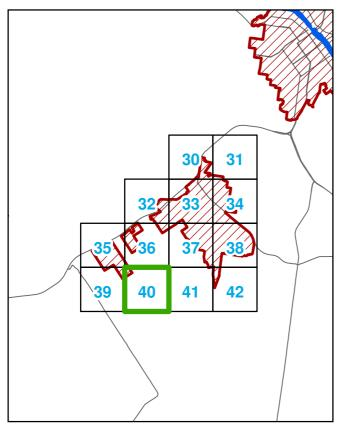






Joins Map 36





### Map 40

Joins Map 41



1:15,000









# 35 **39** 40 **42** 41

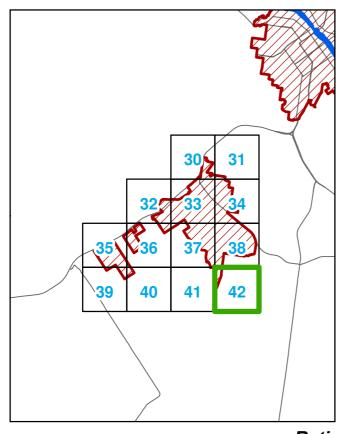
#### **Map 41**

Joins Map 42









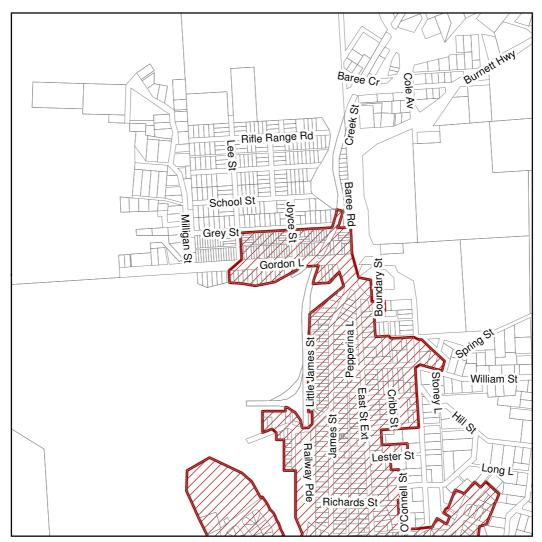


Copyrigh protests this publication. Reproduction by whatever means is prohibited without prior written permission of the Orlied Executive Orlicer, Rockhampton Regional Council. More Rockhampton Regional Council will not be held liable under any circumstances in connection with or arising out of the use of this data nor does it warrant that the data is error free. Any queries should be directed to the Countern Service Centre, Rockhampton Regional Council or telephone 1300 22 55 77. The Digital Cadastral DataBase is current as at June 2017. O'The State Government of Covernation (Dept. of Natural Resources and Mines) 2017.

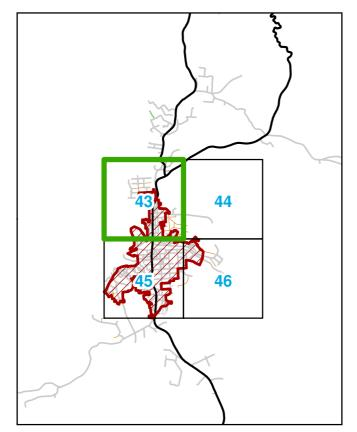








Joins Map 45





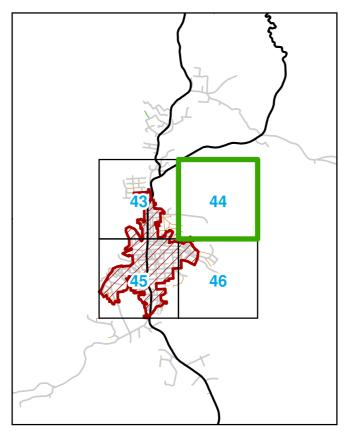
1:15,000







Joins Map 46



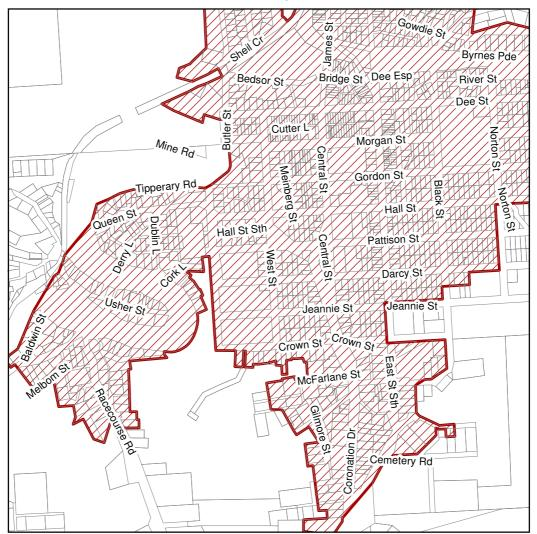


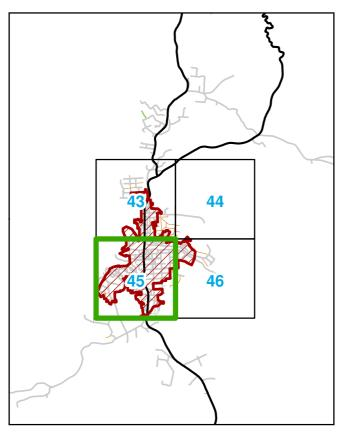
Copyrigh protests this publication. Reproduction by whatever means is prohibited without prior written permission of the Orlied Executive Orlicer, Rockhampton Regional Council. More Rockhampton Regional Council will not be held liable under any circumstances in connection with or arising out of the use of this data nor does it warrant that the data is error free. Any queries should be directed to the Countern Service Centre, Rockhampton Regional Council or telephone 1300 22 55 77. The Digital Cadastral DataBase is current as at June 2017. O'The State Government of Covernation (Dept. of Natural Resources and Mines) 2017.



#### Joins Map 43







#### **Map 45**

Joins Map 46



1:15,000









